CONTRACT SPECIFICATION

Tenders are requested for the following contract to operate a bus service.

| Contract Reference | QC37902 |
|-----------------------------|------------------------------------------------|
| Route Number | E11 |
| Terminus Points | Greenford, Red Lion to Ealing Common, Warwick |
| | Dene |
| Contract Basis | Incentivised |
| Commencement Date | 26 May 2012 |
| Vehicle Type | 45 capacity, single door, single deck vehicles |
| Maximum Approved Dimensions | 8.9 metres long and 2.44 metres wide |
| Advertising Rights | Operator |
| Sponsored Route | No |
| Minimum Performance Std | Departing on Time - No less than 82.00% |
| Extension Threshold | Departing on Time Threshold - 86.00% |
| Minimum Operated Mileage | No less than 98.00% |

Tender Return Date: No later than 12 o'clock on 18 April 2011.

SERVICE SPECIFICATION

CONTENTS

- 1) NOTES
- 2) SCHEDULE REQUIREMENTS & PINCHPOINTS
- 3) QSI POINTS & MILEAGE
- 4) OPERATIONAL CONSIDERATIONS
- 5) CURRENT PERFORMANCE, ROUTE RECORD & IBUS MILEAGE

1) NOTES

Proposed Changes:

At this time, no changes are proposed to the existing service for introduction prior to the commencement of the new Route Agreement for Route No. E11.

Tenderers should note that there are no changes proposed as part of this Service Specification for Route No. E11.

2) SCHEDULE REQUIREMENTS & PINCHPOINTS

2.1) MONDAY TO FRIDAY SCHEDULE REQUIREMENTS & PINCHPOINTS

| | - | | , - | | _ | | |
|-----------------|------------------|------------|--------------------------------|------------------|------------|--|--|
| Greenford, Re | d Lion to Ealing | g Common, | Ealing Common, Warwick Dene to | | | | |
| Warwick Dene | | | Greenford, Red Lion | | | | |
| First departure | no later than 0 | 600. | First departure | no later than 0 | 625. | | |
| 0555 - 2025 | Every 20 min | utes | 0620 - 2030 | Every 20 min | utes | | |
| 2026 - 0030 | Every 30 min | utes | 2031 - 0105 | Every 30 minutes | | | |
| Last departure | no earlier than | 0025. | Last departure | no earlier than | 0100. | | |
| Pinchpoints | | | | | | | |
| West Ealing | 0735 - 0855 | 20 minutes | Castle Bar | 0740 - 0900 | 20 minutes | | |
| Station | 1510 - 1630 | 20 minutes | Park Station | 1455 - 1635 | 20 minutes | | |

2.2) SATURDAY AND GOOD FRIDAY SCHEDULE REQUIREMENTS & PINCHPOINTS

| Greenford, Red | d Lion to Ealing | g Common, | Ealing Common, Warwick Dene to | | | | |
|-----------------|------------------|------------|--------------------------------------|------------------|------------|--|--|
| Warwick Dene | _ | | Greenford, Red Lion | | | | |
| First departure | no later than C | 600. | First departure | no later than 0 | 625. | | |
| 0555 - 0900 | Every 30 minu | utes | 0620 - 0920 | Every 30 min | utes | | |
| 0901 - 1855 | Every 20 minu | ute | 0921 - 1900 | Every 20 minutes | | | |
| 1856 - 0030 | Every 30 minu | utes | 1901 - 0105 | Every 30 minutes | | | |
| Last departure | no earlier than | 0025. | Last departure no earlier than 0100. | | | | |
| Pinchpoints | | | | | | | |
| West Ealing | 0940 - 1100 | 20 minutes | Castle Bar | 0940 - 1100 | 20 minutes | | |
| Station | | | Park Station | | | | |

2.3) SUNDAY AND PUBLIC HOLIDAY SCHEDULE REQUIREMENTS & PINCHPOINTS

| Greenford, Red | d Lion to Ealing | g Common, | Ealing Common, Warwick Dene to | | | | |
|-----------------|------------------|------------|--------------------------------------|------------------|------------|--|--|
| Warwick Dene | - | - | Greenford, Red Lion | | | | |
| First departure | no later than 0 |)645. | First departure | no later than 0 | 720. | | |
| 0640 - 0030 | Every 30 min | utes | 0715 - 0105 | Every 30 minutes | | | |
| Last departure | no earlier than | 0025. | Last departure no earlier than 0100. | | | | |
| Pinchpoints | | | | | | | |
| West Ealing | 1025 - 1155 | 30 minutes | Castle Bar | 1030 - 1200 | 30 minutes | | |
| Station | | | Park Station | | | | |

2.4) BOXING DAY SCHEDULE REQUIREMENTS & PINCHPOINTS

| Greenford, Red | d Lion to Ealing | g Common, | Ealing Common, Warwick Dene to | | | | |
|-----------------|------------------|------------|--------------------------------------|------------------|------------|--|--|
| Warwick Dene | | | Greenford, Red Lion | | | | |
| First departure | no later than 0 | 815. | First departure | no later than 0 | 820. | | |
| 0810 - 0030 | Every 30 min | utes | 0815 - 0105 | Every 30 minutes | | | |
| Last departure | no earlier than | 0025 | Last departure no earlier than 0100. | | | | |
| Pinchpoints | | | | | | | |
| West Ealing | 1025 - 1155 | 30 minutes | Castle Bar | 1030 - 1200 | 30 minutes | | |
| Station | | | Park Station | | | | |

3) QSI POINTS & MILEAGE

It is intended Route No. E11 will have 48 surveys per quarter at the following locations:

| QSI POINTS | |
|-------------------------------------|-----------------------------|
| Towards Ealing Common, Warwick Dene | Towards Greenford, Red Lion |
| Greenford | Ealing Broadway |
| Ealing Broadway | |
| MILEAGE: See Attached iBus Sheets | |

\$ This location observed simultaneously in both directions - counted as two surveys.

4) OPERATIONAL CONSIDERATIONS

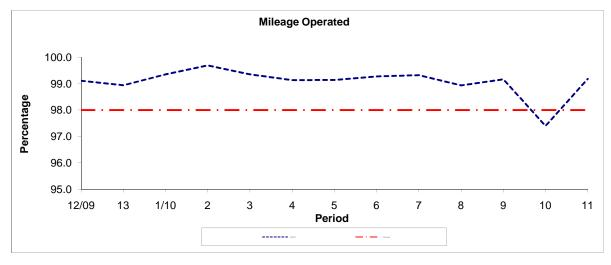
- 4.1) When compiling schedules Tenderers are asked to consider passengers making connections to other services at the following locations: Castle Bar Park Station, West Ealing Station and Ealing Broadway Station
- 4.2) Route No. E11 can suffer unpredictable traffic delays in the Ealing Broadway and Ruislip Road areas.
- 4.3) Smaller buses are used on Route No. E11 due to highway constraints between Bordars Road and Ruislip Road in the Greenford Avenue area
- 4.4) The 2012 Olympic Games open on Friday 27th July and close on Sunday 12th August. The 2012 Paralympic Games start on Wednesday 29th August and close on Sunday 9th September. The Games will result in additional passenger demand across the network, requiring additional capacity on some routes. There will also be a number of road closures in the event areas resulting in route diversions. Operators should be aware there will be implications to them during this time. Full details and any extra resource required will be negotiated with the operator at a later date.

5) CURRENT PERFORMANCE, ROUTE RECORD & IBUS MILEAGE

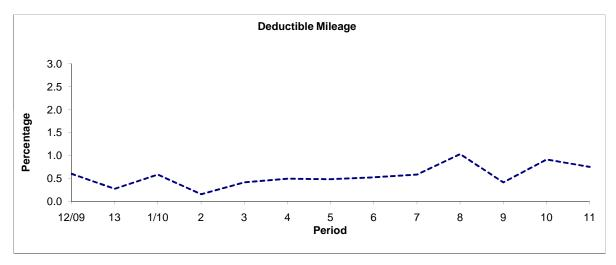
- 5.1) CURRENT PERFORMANCE As per current print out.
- 5.2) ROUTE RECORD As per Busnet Printout.
- 5.3) IBUS MILEAGE As per current print out.

PART B - PERFORMANCE STATISTICS

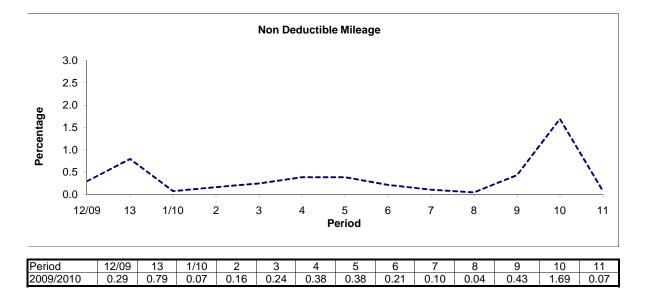
Route E11



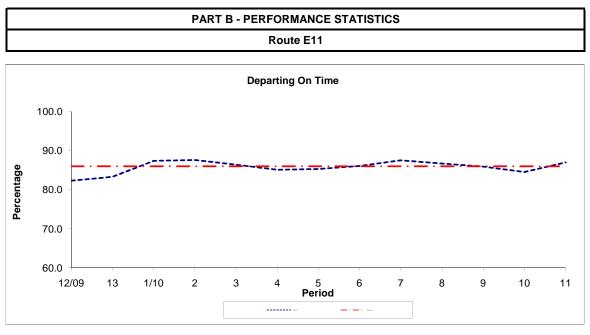
| Period | 12/09 | 13 | 1/10 | 2 | 3 | 4 | 5 | 6 | 7 | 8 | 9 | 10 | 11 |
|--------------|-------|-------|-------|-------|-------|-------|-------|-------|-------|-------|-------|-------|-------|
| 2009/2010 | 99.11 | 98.94 | 99.35 | 99.69 | 99.35 | 99.13 | 99.14 | 99.27 | 99.32 | 98.93 | 99.16 | 97.40 | 99.18 |
| Min Standard | 98.00 | 98.00 | 98.00 | 98.00 | 98.00 | 98.00 | 98.00 | 98.00 | 98.00 | 98.00 | 98.00 | 98.00 | 98.00 |



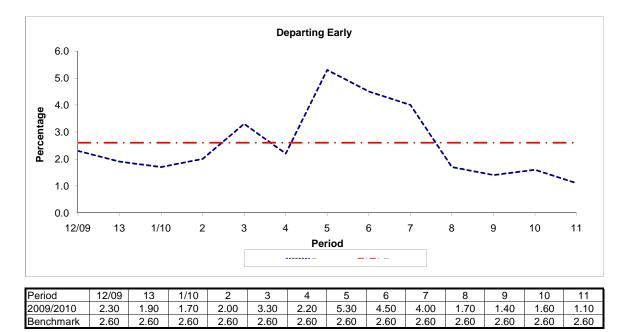
| Period | 12/09 | 13 | 1/10 | 2 | 3 | 4 | 5 | 6 | 7 | 8 | 9 | 10 | 11 |
|-----------|-------|------|------|------|------|------|------|------|------|------|------|------|------|
| 2009/2010 | 0.60 | 0.27 | 0.58 | 0.15 | 0.41 | 0.49 | 0.48 | 0.52 | 0.58 | 1.03 | 0.41 | 0.91 | 0.75 |



| Note : Mileage is based on 4 weeks da |
|---------------------------------------|
|---------------------------------------|



| Period | 12/09 | 13 | 1/10 | 2 | 3 | 4 | 5 | 6 | 7 | 8 | 9 | 10 | 11 |
|--------------|-------|-------|-------|-------|-------|-------|-------|-------|-------|-------|-------|-------|-------|
| 2009/2010 | 82.30 | 83.30 | 87.40 | 87.60 | 86.40 | 85.10 | 85.30 | 86.10 | 87.50 | 86.70 | 85.90 | 84.50 | 87.00 |
| Min Standard | 86.00 | 86.00 | 86.00 | 86.00 | 86.00 | 86.00 | 86.00 | 86.00 | 86.00 | 86.00 | 86.00 | 86.00 | 86.00 |



Note : Reliability is based on 12 weeks rolling data

LONDON BUSES - ROUTE DESCRIPTION

ROUTE E11: Greenford, Red Lion - Ealing Common, Warwick Dene

Date of Structural Change: 5 May 2012. Date of Service Change: 5 May 2012. Reason for Issue: New Tender.

STREETS TRAVERSED

Towards Ealing Common, Warwick Dene: Ruislip Road East, Greenford Avenue, Gifford Gardens, Bridge Avenue, Mayfield Gardens, High Lane, Studland Road, Greenford Avenue, Bordars Road, Copley Close, Framfield Road, Browning Avenue, Drayton Bridge Road, Drayton Green, Sutherland Road, Argyle Road, Drayton Green Road, Uxbridge Road, New Broadway, The Broadway, The Mall, The Common, Warwick Dene.

Towards Greenford, Red Lion: Warwick Dene, Elm Avenue Roundabout, Warwick Dene, The Common, The Mall, The Broadway, New Broadway, Uxbridge Road, Drayton Green Road, Argyle Road, Sutherland Road, Drayton Green, Drayton Bridge Road, Browning Avenue, Framfield Road, Copley Close, Bordars Road, Greenford Avenue, Studland Road, High Lane, Mayfield Gardens, Bridge Avenue, Gifford Gardens, Greenford Avenue, Ruislip Road East.

STANDING AND TURNING POINTS

GREENFORD, RED LION

Public stand for 5 buses in two sections (11 metres and 49 metres) on east side of Windmill Lane commencing 4 metres south of lamp standard No. D.C 678 and extending overall 66 metres south. Overflow stand for 3 buses in three sections (13 metres, 14 metres and 9 metres) on south side of Otter Road. First two sections commencing 1 metre west of No Entry signpost S4 and extending overall 34.5 metres east; third section commencing level with No Entry signpost S3 and extending 9 metres east. Buses proceed from Ruislip Road East via Greenford Road, Otter Road and Windmill Lane to stand, departing via Windmill Lane and The Broadway to Ruislip Road East. Set down in Ruislip Road East, at Stop M and pick up in Ruislip Road East, at Stop K.

| AVAILABILITY: | At any time. |
|-------------------------|-------------------------------------------------------------|
| OPERATING RESTRICTIONS: | No more than 1 bus on Route E11 should be scheduled |
| | to stand at any one time. |
| MEAL RELIEFS: | No meal relief vehicles to stand at any time. |
| FERRY VEHICLES: | No ferry vehicles to park on stand at any time. |
| DISPLAY: | Greenford Broadway. |
| OTHER INFORMATION: | Stand 2 is for use only if stand 1 is full. Council toilets |
| | available 0800-2000 daily. |

EALING, COURTFIELD GARDENS

Public stand for one bus on south side of Courtfield Gardens, commencing at a point opposite Nos 12/14.

From Ealing Common, Warwick Dene.

Buses proceed from Argyle Road via Courtfield Gardens to stand, departing via Courtfield Gardens, Drayton Green and Sutherland Road to Argyle Road. Set down in Argyle Road, at Stop A and pick up in Argyle Road, at Stop DK.

From Greenford, Red Lion.

Buses proceed from Drayton Bridge Road via Drayton Green, Sutherland Road, Argyle Road and Courtfield Gardens to stand, departing via Courtfield Gardens to Drayton Bridge Road. Set down in Drayton Bridge Road, at Stop DH and pick up in Drayton Bridge Road, at Stop DM.

| AVAILABILITY: | At any time. |
|-------------------------|-------------------------------------------------|
| OPERATING RESTRICTIONS: | Unscheduled curtailments only. |
| MEAL RELIEFS: | No meal relief vehicles to stand at any time. |
| FERRY VEHICLES: | No ferry vehicles to park on stand at any time. |
| DISPLAY: | Drayton Green. |

WEST EALING, MATTOCK LANE (from Greenford, Red Lion)

Public stand on south side of Mattock Lane, commencing at a point opposite Chapel Road, 6 metres east of lamp standard No 46 and extending 11 metres east. Buses proceed from Uxbridge Road via Culmington Road and Mattock Lane to stand, departing via Mattock Lane and Northfield Avenue to Drayton Green Road. Set down in Uxbridge Road, at Stop M and pick up in Drayton Green Road, at Stop E.

| AVAILABILITY: |
|-------------------------------|
| OPERATING RESTRICTIONS |
| MEAL RELIEFS: |
| FERRY VEHICLES: |
| DISPLAY: |

At any time. Unscheduled curtailments only. No meal relief vehicles to stand at any time. No ferry vehicles to park on stand at any time. West Ealing.

EALING BROADWAY, HAVEN GREEN, STAND Z3/Z4 (from Greenford, Red Lion)

Public stand for 5 buses at Stops Z3 and Z4 on south side of Haven Green (diagonal) commencing 11 metres west of lamp standard No. 37S8 and extending 49 metres east. Buses proceed from New Broadway via Spring Bridge Road, Haven Green (West Side), Haven Green (North Side), Haven Green (East Side) and Haven Green (Diagonal) to stand, departing via Haven Green (Diagonal), Haven Green (North Side), Haven Green (East Side) and The Broadway to New Broadway. Set down in New Broadway, at Stop X and pick up in New Broadway, at Stop R.

| AVAILABILITY: | At any time. |
|-------------------------|-------------------------------------------------|
| OPERATING RESTRICTIONS: | Unscheduled curtailments only |
| MEAL RELIEFS: | No meal relief vehicles to stand at any time. |
| FERRY VEHICLES: | No ferry vehicles to park on stand at any time. |
| DISPLAY: | Ealing Broadway. |
| | |

EALING COMMON, WARWICK DENE

Public stand for one bus on east side of Warwick Dene, commencing 22 metres north of the northern kerbline of Elm Avenue and extending 17 metres north. Buses proceed from Warwick Dene direct to stand, departing to Warwick Dene (Northbound). Set down in Warwick Dene, EW and pick up in Warwick Dene, EW.

| AVAILABILITY: OPERATING RESTRICTIONS: | At any time. No more than 1 bus on Route E11 should be scheduled to stand at any one time. |
|------------------------------------------|--------------------------------------------------------------------------------------------------|
| MEAL RELIEFS: | No meal relief vehicles to stand at any time. |
| FERRY VEHICLES: | No ferry vehicles to park on stand at any time. |
| DISPLAY: | Ealing, Warwick Dene. |

Transport for London - Live Mileage List

| Route Number: | E11 |
|-----------------------|--------------------|
| Service Change Number | 19575 |
| Date | 4th September 2009 |

OUT DIRECTION

| | | OUTDIRECTION | | |
|----------------------|-------------|-----------------------------|---------|--------|
| Timing Point Code | Stop Number | Stop Name | Metres | Miles |
| GNFDRL S | GNFDRL S | GREENFORD, RED LION | Wietres | Whites |
| GNFDRL | 2030 | Clifton Road | 0 | 0.00 |
| GFAVRR | 15346 | Brentside High School | 687 | 0.43 |
| | 14091 | Kennedy Road | 196 | 0.12 |
| | H0989 | Greenford Avenue | 264 | 0.16 |
| | H0988 | Bridge Avenue | 140 | 0.09 |
| | H0987 | Beechmount Avenue | 260 | 0.16 |
| | H0986 | High Laneh986 | 166 | 0.10 |
| HILNSC | H0985 | Studland Road | 183 | 0.11 |
| | H0984 | High Lane | 102 | 0.06 |
| | H0983 | High Lane | 206 | 0.13 |
| | H0974 | Greenford Avenue | 237 | 0.15 |
| GFAVBR | BP3172 | Bordars Walk | 398 | 0.25 |
| | BP3183 | Cuckoo Avenue | 275 | 0.17 |
| | BP3173 | Copley Close | 238 | 0.15 |
| CBPKSN | BP3174 | Castle Bar Park | 118 | 0.07 |
| | BP3175 | Cheyne Path | 235 | 0.15 |
| | BP3176 | Framfield Road | 225 | 0.14 |
| | BP3171 | Browning Avenue | 195 | 0.12 |
| DRGNSN | BP3170 | Drayton Bridge Road | 152 | 0.09 |
| | 15795 | Drayton Green | 425 | 0.26 |
| | 33858 | Sutherland Avenue | 456 | 0.28 |
| WEALSN | 33857 | West Ealing Station | 235 | 0.15 |
| UXRDNA | 33854 | Drayton Green Road | 329 | 0.20 |
| | 3064 | Broughton Road | 253 | 0.16 |
| | 3062 | St Leonard's Road | 292 | 0.18 |
| | 3058 | Longfield Avenue | 270 | 0.17 |
| EALBCH | 737 | Christchurch | 236 | 0.15 |
| | 734 | Ealing Broadway Station | 227 | 0.14 |
| | 20519 | North Common Road | 399 | 0.25 |
| EALCWD | BP1635 | The Common / Warwick Dene | 660 | 0.41 |
| | EALCWD S | EALING COMMON, WARWICK DENE | 0 | 0.00 |
| | | | | |

| TOTAL ROUTE MILEAGE - OUT | 8059 | 5.01 |
|---------------------------|--------|-------|
| DIRECTION | metres | miles |

| BACK DIRECTION | | | | |
|----------------------|-------------|---------------------------|--------|-------|
| Timing Point Code | Stop Number | Stop Name | Metres | Miles |
| EALCWD S | EALCWD S | LING COMMON, WARWICK DEN | Ξ | |
| EALCWD | BP1635 | The Common / Warwick Dene | 0 | 0.00 |
| | 733 | Ealing Broadway | 949 | 0.59 |
| EALBCH | 18849 | Ealing Town Hall | 547 | 0.34 |
| | BP1361 | St Leonards Road | 334 | 0.21 |
| | 33864 | Dane Road | 289 | 0.18 |
| UXRDNA | 33855 | Drayton Green Road | 357 | 0.22 |
| WEALSN | 33856 | West Ealing Station | 314 | 0.20 |
| | 15797 | Argyle Road | 279 | 0.17 |
| | 15796 | Drayton Green | 443 | 0.28 |
| DRGNSN | BP3228 | Drayton Bridge Road | 368 | 0.23 |
| | BP3182 | Framfield Road | 174 | 0.11 |
| | BP3181 | Stafford Court | 189 | 0.12 |
| | BP3180 | Radnor Court | 181 | 0.11 |
| CBPKSN | BP3179 | Castle Bar Park Station | 259 | 0.16 |
| | BP3178 | Cuckoo Avenue | 330 | 0.21 |
| GFAVBR | BP3177 | Bordars Walk | 247 | 0.15 |
| | H0982 | Greenford Avenue | 418 | 0.26 |
| | H0976 | High Lane | 349 | 0.22 |
| HILNSC | H0977 | Hobbayne Road | 275 | 0.17 |
| | H0978 | Mayfield Gardens | 184 | 0.11 |
| | H0979 | Beechmount Avenue | 168 | 0.10 |
| | H0980 | Bridge Avenue | 168 | 0.10 |
| | H0981 | Greenford Avenue | 141 | 0.09 |
| | 14090 | Kennedy Road | 270 | 0.17 |
| GFAVRR | 15345 | Brentside High School | 203 | 0.13 |
| GNFDRL | BP095 | Clifton Road | 677 | 0.42 |
| | GNFDRL S | GREENFORD, RED LION | 0 | 0.00 |
| | | | | |

| TOTAL ROUTE MILEAGE - BACK | 8113 | 5.04 |
|----------------------------|--------|-------|
| DIRECTION | metres | miles |