7. Service Specification

Route: 134 & N134 Contract Reference: QC63302

This Service Specification forms section 7 of the ITT and should be read in conjunction with the ITT document, Version 1 dated 29 September 2011.

You are formally invited to tender for the provision of the bus service detailed below and in accordance with this Service Specification. Tenderers must ensure that a Compliant Tender is submitted and this will only be considered for evaluation if all parts of the Tender documents, as set out in section 11, have been received by the Corporation by the Date of Tender. The Tender must be fully completed in the required format, in accordance with the Instructions to Tenderers. A Compliant Tender must comply fully with the requirements of the Framework Agreement; adhere to the requirements of the Service Specification; and reflect the price of operating the Services with new vehicles.

Route Number	134 & N134
Terminus Points	North Finchley, Tally Ho Corner and Tottenham
	Court Road Station
Contract Basis	Incentivised
Commencement Date	2 nd February 2019
Vehicle Type	87 capacity, dual door, double deck vehicles (see attached letter)
Current Maximum Approved	10.5 metres long and 2.55 metres wide
Dimensions	-
New Vehicles Mandatory	Yes
Hybrid Price Required	Yes
Sponsored Route	No
Advertising Rights	Operator
Minimum Performance Standard	Average Excess Wait Time - No more than 1.30
- Route No. 134	minutes
Extension Threshold	Average Excess Wait Time Threshold - 1.20
- Route No. 134	minutes
Minimum Operated Mileage	No less than 98%
Standard - Route No. 134	
Departing On Time	Departing on Time - No less than 86%
- Route No. N134	
Minimum Operated Mileage	No less than 99%
Standard - Route No. N134	

The Date of Tender for this ITT is: No later than 12 Noon on Monday 27th November 2017

Tenderers should refer to section 3 of Part A for the Service Specification Explanatory Notes and Appendix B of section 5 for the Example Service Specification of the ITT document.

SERVICE SPECIFICATION

- 1) SERVICE SPEC ROUTE SPECIFICATION INFORMATION
- 2) NOTES
- 3) SCHEDULE REQUIREMENTS & PINCHPOINTS
- 4) OPERATIONAL CONSIDERATIONS
- 5) ROUTE RECORD, CURRENT PERFORMANCE, QSI BY TIME OF DAY, IBUS MILEAGE & QSI POINTS

2) NOTES

Proposed Changes:

At this time, the Corporation expects to implement a change to the existing service prior to the commencement of the new Route Agreement for Route No. 134 & N134.

- In conjunction with the proposed West End Project and two way operation of Tottenham Court Road, southbound routeings will move from Gower Street to Tottenham Court Road from December 2018.
- Please see Section 5 for a full list of streets traversed and standing arrangements.

Tenderers should note that there are no changes proposed as part of this Service Specification for Route No. 134 & N134.

The Mayor and Transport for London (TfL) have developed a proposal for an Ultra Low Emission Zone (ULEZ) in Central London.

The ULEZ is planned to take effect during the life of this contract and will apply 24 hours a day, 7 days a week. All double deck buses operating for TfL within the zone will be required to be hybrid (to Euro VI or better emissions standard).

- The designation Route No. N134 is used for contractual purposes only. This service will be marketed as Route No. 134. This includes all publicity, including destination blind displays.
- Tenderers must identify the cost of the Nightly element of this service separately.

Operators should provide the following prices:

- 1. Annual diesel-electric hybrid price based on minimum 5 year contract.
- 2. Annual electric price based on a minimum 5 year contract. Tenders should outline the strategy they would adopt for recharging these vehicles, together with any other operational and infrastructure assumptions, within the tender submission.

Tenders should detail the implementation strategy for electric buses. Operators must refer to the attached letter.

2) NOTES - continued

Tenderers are encouraged to offer alternative vehicle options in accordance with Part 9 of their tender, including but not limited to:

- 1. New two door, single staircase vehicles inspired by the New Routemaster in respect of both their external and internal design, to the appropriate specification agreed between TfL and the manufacturers.
- 2. Vehicles that offer genuine increased capacity on two axles and are certified as such.
- 3. Modifications to reduce emissions and fuel consumption (including energy storage, engine stop/start, extended zero-emission range and/or energy efficient components)
- 4. Existing vehicles. Separate costs must be provided both excluding and including the cost of upgrading to Euro VI standards. The inclusive costs should be on a per bus per annum basis.

Full iBus Monitoring was introduced on all night routes with effect from 1 April 2014.

Tenderers are therefore advised that on contracts where there is a night service both the day and night elements will be incentivised from the commencement of the Route Agreement in accordance with clause 46 of Annex B Terms and Conditions, using the Minimum Performance Standard(s) specified in Part 1 of the ITT.

3) SCHEDULE REQUIREMENTS & PINCHPOINTS

3.1) MONDAY TO FRIDAY SCHEDULE REQUIREMENTS & PINCHPOINTS

North Finchley	, Tally Ho Corr	er to	Tottenham C	ourt Road Stat	ion to North			
Shaftesbury Av	venue, Blooms	bury Street	Finchley, Tall	y Ho Corner				
First departure	no later than ()525.	First departur	e no later than	0610.			
0520 - 0600	Every 12 min	utes	0605 - 0645	Every 12 min	utes			
0601 - 0645	Every 7-8 m	inutes	0646 - 0745	Every 7-8 m	inutes			
	(8 buses per	hour)		(8 buses per	hour)			
0646 - 1900	Every 6 min	utes	0746 - 1930	Every 6 minutes				
1901 - 2100	Every 7-8 m	inutes	1931 - 2200	Every 7-8 m	inutes			
	(8 buses per	hour)		(8 buses per	hour)			
2101 - 2315	Every 10 min	utes	2201 - 0005	Every 10 min	utes			
Last departure	no earlier than	2310.	Last departur	e no earlier tha	an 2400.			
Pinchpoints								
Kentish Town	0730 - 0900	6 minutes	Highgate	0735 - 0835	8 minutes			
Station	1500 - 1630	6 minutes	Station,	0836 - 0900	6 minutes			
			Woodman	1500 - 1630	6 minutes			

3.2) SATURDAY AND GOOD FRIDAY SCHEDULE REQUIREMENTS & PINCHPOINTS

North Finchley	, Tally Ho Corn	er to	Tottenham Co	ourt Road Stati	on to North			
Shaftesbury Av	venue, Bloomsb	oury Street	Finchley, Tall	y Ho Corner				
First departure	no later than 0	525.	First departur	e no later than	0610.			
0520 - 0555	Every 15 minu	ites	0605 - 0635	Every 15 min	utes			
0556 - 0655	Every 12 minu	ites	0636 - 0735	Every 12 min	utes			
0656 - 0755	Every 10 minu	ites	0736 - 0835	Every 10 minutes				
0756 - 0900	Every 7-8 mi	nutes	0836 - 0935	inutes				
	(8 buses per h	nour)		(8 buses per l	nour)			
0901 - 1900	Every 6 minu	ites	0936 - 1930	Every 6 minutes				
1901 - 2100	Every 7-8 mi	nutes	1931 - 2200	Every 7-8 m	inutes			
	(8 buses per h	nour)		(8 buses per l	nour)			
2101 - 2315	Every 10 minu	ıtes	2201 - 0005	Every 10 min	utes			
Last departure	no earlier than	2310.	Last departur	e no earlier tha	ın 2400.			
Pinchpoints								
Kentish Town	0935 - 1100	6 minutes	Highgate	0930 - 1005	8 minutes			
Station			Station, Woodman	1006 - 1100	6 minutes			

3) SCHEDULE REQUIREMENTS & PINCHPOINTS - continued

3.3) SUNDAY AND PUBLIC HOLIDAYS (EXCEPT GOOD FRIDAY AND CHRISTMAS DAY) SCHEDULE REQUIREMENTS & PINCHPOINTS

North Finchley	, Tally Ho Corn	er to	Tottenham C	ourt Road Stati	on to North				
Shaftesbury Av	venue, Blooms	bury Street	Finchley, Tall	y Ho Corner					
First departure	no later than 0)525.	First departur	e no later than	0610.				
0520 - 0755	Every 15 mini	utes	0605 - 0835	Every 15 min	utes				
0756 - 0855	Every 12 mini	utes	0836 - 0935	Every 12 minutes					
0856 - 0955	Every 7-8 m	inutes	0936 - 1035	,					
	(8 buses per l	nour)		(8 buses per l	hour)				
0956 - 1900	Every 6-7 m		1036 - 1930	1930 Every 6-7 minutes					
	(9 buses per l	nour)		(9 buses per l	hour)				
1901 - 1930	Every 7-8 m	inutes	1931 - 2030	Every 7-8 m	inutes				
	(8 buses per l	nour)		(8 buses per	hour)				
1931 - 2315	Every 10 mini	utes	2031 - 0005	Every 10 min	utes				
Last departure	no earlier than	2310.	Last departur	e no earlier tha	n 2400.				
Pinchpoints									
Kentish Town	1005 - 1030	8 minutes	Highgate	1005 - 1105	8 minutes				
Station			Station,						
	1031 - 1130	7 minutes	Woodman	1106 - 1130	7 minutes				

Tenderers must identify the cost of the Boxing Day element of this service separately.

3.4) NIGHTLY

···, ·····-·								
North Finchley, Tally Ho Corner to	Tottenham Court Road Station to North							
Shaftesbury Avenue, Bloomsbury Street	Finchley, Tally Ho Corner							
First departure no later than 2330.	First departure no later than 0015.							
2325 - 0520 Every 30 minutes	0010 - 0605 Every 30 minutes							
Last departure no earlier than 0515.	Last departure no earlier than 0600.							

Tenderers must identify the cost of the Nightly element of this service separately.

4) OPERATIONAL CONSIDERATIONS

- 4.1) Route No. 134 should interwork with Route No. N134 to form a seamless 24 hour service.
- 4.2) Football matches and events at Emirates Stadium can also cause traffic congestion in the Archway Station/Junction Road area.
- 4.3) The Elizabeth line is expected to open in December 2018 and 3 separate services will operate from Paddington to Abbey Wood/Heathrow and from Liverpool Street to Shenfield. The full Elizabeth line service will operate from Reading and Heathrow to Shenfield and Abbey Wood and is expected to commence in late 2019. The construction impacts of the Elizabeth line could affect Route Nos. 134 & N134. There is potential for a change in passenger demand once the line becomes fully operational. A review, post opening of the Elizabeth line, will be undertaken if required.
- 5) ROUTE RECORD, CURRENT PERFORMANCE, QSI BY TIME OF DAY, IBUS MILEAGE & QSI POINTS
- 5.1) ROUTE RECORD
 As per Busnet printout.
- 5.2) CURRENT PERFORMANCE As per current print out.
- 5.3) QSI BY TIME OF DAY As per current print out.
- 5.4) IBUS MILEAGE & QSI POINTS As per current print out.

LONDON BUSES - ROUTE DESCRIPTION

ROUTE 134: North Finchley - Tottenham Court Road Station (24 hour service)

Date of Structural Change: 2 February 2019.

Date of Service Change: 2 February 2019.

Reason for Issue: New Tender.

STREETS TRAVERSED

<u>Towards Tottenham Court Road Station:</u> North Finchley High Road, Woodhouse Road, Colney Hatch Lane, Muswell Hill Broadway, Muswell Hill Road, Archway Road, Junction Road, Fortess Road, Kentish Town Road, Camden Street, Camden Road, Bayham Street, Crowndale Road, Hampstead Road, Harrington Square, Hampstead Road, Euston Road, Tottenham Court Road, New Oxford Street, Shaftesbury Avenue, High Holborn.

<u>Towards North Finchley:</u> High Holborn, St Giles High Street, Earnshaw Street, New Oxford Street, Tottenham Court Road, Hampstead Road, Camden High Street, Kentish Town Road, Fortess Road, Junction Road, Highgate Hill, Tollhouse Way, Archway Road, Muswell Hill Road, Muswell Hill Broadway, Colney Hatch Lane, Woodhouse Road, Kingsway, Ballards Lane.

AUTHORISED STANDS, CURTAILMENT POINTS, & BLIND DESCRIPTIONS

Please note that only stands, curtailment points, & blind descriptions as detailed in this contractual document may be used.

NORTH FINCHLEY HIGH ROAD

Public offside stand for 4 buses on west side of High Road outside Tally Ho Public House commencing 20.7 metres south of lamp standard No. 151 and extending 44 metres north. Buses proceed from Ballards Lane via North Finchley High Road to stand, departing to North Finchley High Road. Set down in Ballards Lane, Stop Z2 (BP3223 - Tally Ho Corner, Last Stop on LOR: BP3223 - Tally Ho Corner) and pick up in North Finchley High Road, Stop E (28900 - North Finchley Bus Station, First Stop on LOR: 28900 - North Finchley Bus Station).

AVAILABILITY: At any time.

OPERATING RESTRICTIONS: No more than 3 buses on Route 134 should be

scheduled to stand at any one time.

MEAL RELIEFS: No meal relief vehicles to stand at any time. FERRY VEHICLES: No ferry vehicles to park on stand at any time.

BLIND DISPLAY: North Finchley.

OTHER INFORMATION: Toilet facilities available 24hrs.

FRIERN BARNET, WOODHOUSE ROAD (from TOTTENHAM COURT ROAD STATION)

Public stand for 2 buses on south side of Woodhouse Road, commencing at rear of bus stop 9945 and extending 24 metres east.

Buses proceed from Woodhouse Road direct to stand, departing via Woodhouse Road and Circumnavigate Roundabout At Junction With Summers Lane to Woodhouse Road. Set down in Woodhouse Road, at Stop FL (9945 - Colney Hatch Lane, Last Stop on LOR: 9945 - Colney Hatch Lane) and pick up in Woodhouse Road, at Stop FW (9944 - Colney Hatch Lane, First Stop on LOR: 9944 - Colney Hatch Lane).

AVAILABILITY: At any time.

OPERATING RESTRICTIONS: Unscheduled curtailments only.

MEAL RELIEFS: No meal relief vehicles to stand at any time. FERRY VEHICLES: No ferry vehicles to park on stand at any time.

BLIND DISPLAY: Friern Barnet.

MUSWELL HILL BROADWAY

From North Finchley.

Buses proceed from Muswell Hill Broadway departing to Muswell Hill Broadway. Set down in Muswell Hill Broadway, at Stop B (1145 - Muswell Hill, Last Stop on LOR: 1145 - Muswell Hill) and pick up in Muswell Hill Broadway, at Stop A (1146 - Queens Avenue, First Stop on LOR: 1146 - Queens Avenue).

From Tottenham Court Road Station.

Buses proceed from Muswell Hill Broadway departing to Muswell Hill Broadway. Set down in Muswell Hill Broadway, at Stop F (1147 - Muswell Hill, Last Stop on LOR: 1147 - Muswell Hill) and pick up in Muswell Hill Broadway, at Stop E (1148 - Queens Avenue, First Stop on LOR: 1148 - Queens Avenue).

AVAILABILITY: At any time.

OPERATING RESTRICTIONS: Turning Point Only - Buses must not stand

BLIND DISPLAY: Muswell Hill.

ALEXANDRA PARK, VICTORIA STAKES

Public stand for two buses on east side of Alexandra Palace Way, opposite Buckingham Lodge commencing 41 metres north of the centre of Priory Road and extending 19 metres north.

From North Finchley.

Buses proceed from Muswell Hill Broadway via Muswell Hill and Alexandra Palace Way to stand, departing via Alexandra Palace Way and Muswell Hill to Muswell Hill Broadway. Set down in Muswell Hill Broadway, at Stop B (1145 - Muswell Hill, Last Stop on LOR: 1145 - Muswell Hill) and pick up in Muswell Hill Broadway, at Stop A (1146 - Queens Avenue, First Stop on LOR: 1146 - Queens Avenue).

From Tottenham Court Road Station.

Buses proceed from Muswell Hill Broadway via Muswell Hill and Alexandra Palace Way to stand, departing via Alexandra Palace Way and Muswell Hill to Muswell Hill Broadway. Set down in Muswell Hill Broadway, at Stop F (1147 - Muswell Hill, Last Stop on LOR: 1147 - Muswell Hill) and pick up in Muswell Hill Broadway, at Stop E (1148 - Queens Avenue, First Stop on LOR: 1148 - Queens Avenue).

AVAILABILITY: At any time.

OPERATING RESTRICTIONS: Unscheduled curtailments only

MEAL RELIEFS: No meal relief vehicles to stand at any time. FERRY VEHICLES: No ferry vehicles to park on stand at any time.

BLIND DISPLAY: Muswell Hill.

ARCHWAY STATION, MACDONALD ROAD

Private stand for up to 16 buses in Bus Parking Area between east side of MacDonald Road and north side of Vorley Road.

From North Finchley.

Buses proceed from St John's Way via Highgate Hill, Macdonald Road and Bus Parking Area to stand, departing via Bus Parking Area and Vorley Road to Junction Road. Set down in Macdonald Road, at Alighting Point (26434 - Archway / Macdonald Road, Last Stop on LOR: 9861 - Waterlow Road) and pick up in Junction Road, at Stop V (12619 - Archway Station <> / Junction Road, First Stop on LOR: 526 - Archway Station <>).

From Tottenham Court Road Station.

Buses proceed from Junction Road via Highgate Hill, Macdonald Road and Bus Parking Area to stand, departing via Bus Parking Area, Vorley Road, Junction Road, Highgate Hill, Tollhouse Way, Archway Road and St John's Way to Junction Road. Set down in Junction Road, at Stop V (12619 - Archway Station <> / Junction Road, Last Stop on LOR: 526 - Archway Station <>) and pick up in Junction Road, at Stop W (33985 - Archway Station <>).

AVAILABILITY: At any time.

OPERATING RESTRICTIONS: Unscheduled curtailments only.

MEAL RELIEFS: No meal relief vehicles to stand at any time. FERRY VEHICLES: No ferry vehicles to park on stand at any time.

BLIND DISPLAY: Archway.

KENTISH TOWN STATION (from TOTTENHAM COURT ROAD STATION)

Buses proceed from Kentish Town Road via Highgate Road, Fortess Walk and Fortess Road departing to Kentish Town Road. Set down in Kentish Town Road, at Stop KF (1077 - Kentish Town Station *⇔* #, Last Stop on LOR: 1077 - Kentish Town Station *⇔* #) and pick up in Kentish Town Road, at Stop KE (1078 - Kentish Town Station *⇔* #, First Stop on LOR: 1078 - Kentish Town Station *⇔* #).

AVAILABILITY: At any time.

OPERATING RESTRICTIONS: Turning Point Only - Buses must not stand

BLIND DISPLAY: Kentish Town.

CAMDEN TOWN, CAMDEN GARDENS (from TOTTENHAM COURT ROAD STATION)

Public stand for three buses on north side of Camden Gardens, commencing 3 metres west of Camden Street and extending 31 metres west to a point 3 metres east of Kentish Town Road.

Buses proceed from Kentish Town Road via Camden Gardens to stand, departing via Camden Gardens and Camden Street to Camden Road. Set down in Kentish Town Road, at Stop L (20407 - Kentish Town Road, Last Stop on LOR: 20407 - Kentish Town Road) and pick up in Camden Road, at Stop S (324 - Camden Town Station ⋄, First Stop on LOR: 324 - Camden Town Station ⋄).

AVAILABILITY: At any time.

OPERATING RESTRICTIONS: Unscheduled curtailments only.

MEAL RELIEFS: No meal relief vehicles to stand at any time. FERRY VEHICLES: No ferry vehicles to park on stand at any time.

BLIND DISPLAY: Camden Town.

CAMDEN TOWN, BAYHAM STREET (from North Finchley)

Public stand on east side of Bayham Street, commencing opposite the party wall of "The Laurel Tree"/AFCO 95-111 and extending 26 metres south.

Buses proceed from Camden Road via Bayham Street to stand, departing via Bayham Street and Pratt Street to Camden High Street. Set down in Camden Road, at Stop S (324 - Camden Town Station ⋄, Last Stop on LOR: 324 - Camden Town Station ⋄) and pick up in Camden High Street, at Stop Y (34182 - Camden Town Station ⋄, First Stop on LOR: 34182 - Camden Town Station ⋄).

AVAILABILITY: At any time.

OPERATING RESTRICTIONS: Unscheduled curtailments only.

MEAL RELIEFS: No meal relief vehicles to stand at any time. FERRY VEHICLES: No ferry vehicles to park on stand at any time.

BLIND DISPLAY: Camden Town.

MORNINGTON CRESCENT STATION (from North Finchley)

Public stand for two buses on east side (offside) of Hampstead Road, commencing 49 metres south of Harrington Square (north arm) and extending 26 metres south. Buses proceed from Harrington Square (East And South Sides) via Hampstead Road to stand, departing to Hampstead Road. Set down in Harrington Square, at Stop C (33291 - Mornington Crescent Station \Leftrightarrow) and pick up in Hampstead Road, at Stop A (14639 - Mornington Crescent Station \Leftrightarrow). First Stop on LOR: 14639 - Mornington Crescent Station \Leftrightarrow).

AVAILABILITY: At any time.

OPERATING RESTRICTIONS: Unscheduled curtailments only.

MEAL RELIEFS: No meal relief vehicles to stand at any time. FERRY VEHICLES: No ferry vehicles to park on stand at any time.

BLIND DISPLAY: Mornington Crescent.

WARREN STREET STATION, UNIVERSITY COLLEGE HOSPITAL (from North Finchley)

Public stand for four buses on nearside of slip road on south side of Euston Road between Tottenham Court Road and Gower Street, commencing 5 metres west of a point opposite lamp standard no. 301 extending 40 metres west.

Buses proceed from Hampstead Road via Euston Road to stand, departing via Euston Road, Gower Street and Grafton Way to Tottenham Court Road. Set down in Hampstead Road, at Stop R (33549 - Warren Street Station ⟨⇒ / Euston Road, Last Stop on LOR: 33549 - Warren Street Station ⟨⇒ / Euston Road) and pick up in Tottenham Court Road, at Stop X (8348 - Warren Street Station ⟨⇒, First Stop on LOR: 8348 - Warren Street Station ⟨⇒).

AVAILABILITY: At any time.

OPERATING RESTRICTIONS: Unscheduled curtailments only

MEAL RELIEFS: No meal relief vehicles to stand at any time. FERRY VEHICLES: No ferry vehicles to park on stand at any time.

BLIND DISPLAY: Warren Street.

TOTTENHAM COURT ROAD STN, ST GILES HIGH STREET SOUTH

Public stand for 2 buses on south side of St. Giles High Street between New Compton Street and Shaftesbury Avenue.

Buses proceed from High Holborn direct to stand, departing to High Holborn. Set down in High Holborn, at Stop Q (BP4925 - St Giles High Street, Last Stop on LOR: BP1722 - New Oxford Street) and pick up in High Holborn, at Stop Q (BP4925 - St Giles High Street, First Stop on LOR: 166 - Tottenham Court Road Station<).

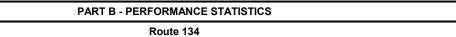
AVAILABILITY: At any time.

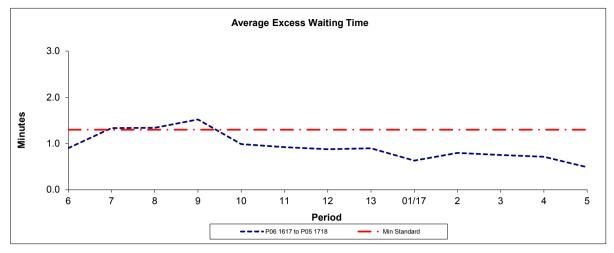
OPERATING RESTRICTIONS: No more than 2 buses on Route 134 should be

scheduled to stand at any one time.

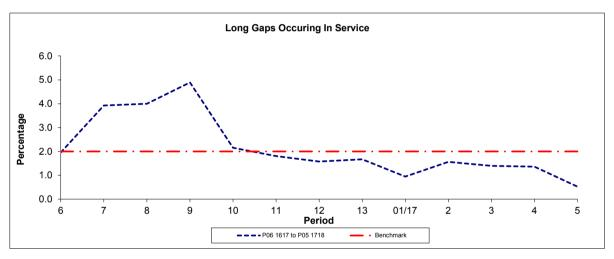
MEAL RELIEFS: No meal relief vehicles to stand at any time. FERRY VEHICLES: No ferry vehicles to park on stand at any time.

BLIND DISPLAY: Tottenham Court Road.





Period	6	7	8	9	10	11	12	13	01/17	2	3	4	5
P06 1617 to P05 1718	0.90	1.33	1.34	1.52	0.99	0.92	0.87	0.90	0.63	0.80	0.75	0.71	0.49
Min Standard	1.30	1.30	1.30	1.30	1.30	1.30	1.30	1.30	1.30	1.30	1.30	1.30	1.30

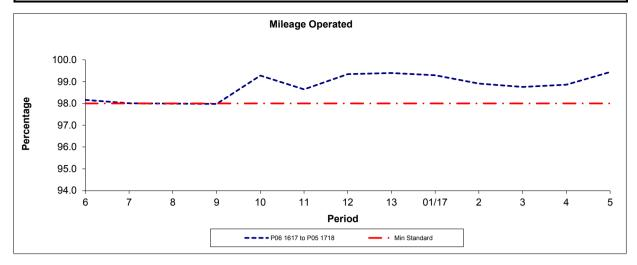


Period	6	7	8	9	10	11	12	13	01/17	2	3	4	5
P06 1617 to P05 1718	2.0	3.9	4.0	4.9	2.2	1.8	1.6	1.7	0.9	1.6	1.4	1.4	0.5
Benchmark	2.0	2.0	2.0	2.0	2.0	2.0	2.0	2.0	2.0	2.0	2.0	2.0	2.0

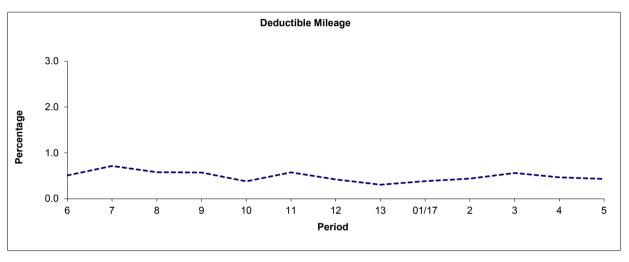
Note: Reliability is actual performance under full iBus (4 weeks data).

Minimum Standards and Benchmarks are those applicable under the new contract.

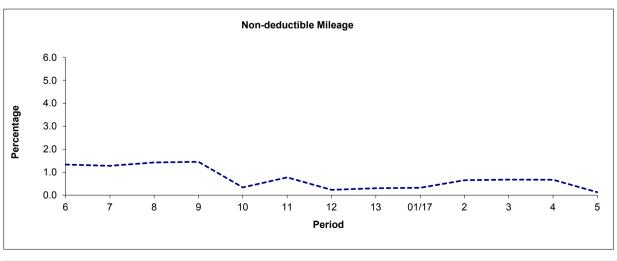
PART B - PERFORMANCE STATISTICS Route 134



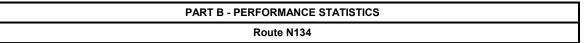
Period	6	7	8	9	10	11	12	13	01/17	2	3	4	5
P06 1617 to P05 1718	98.16	98.01	97.99	97.98	99.28	98.65	99.35	99.40	99.30	98.91	98.76	98.86	99.44
Min Standard	98.00	98.00	98.00	98.00	98.00	98.00	98.00	98.00	98.00	98.00	98.00	98.00	98.00

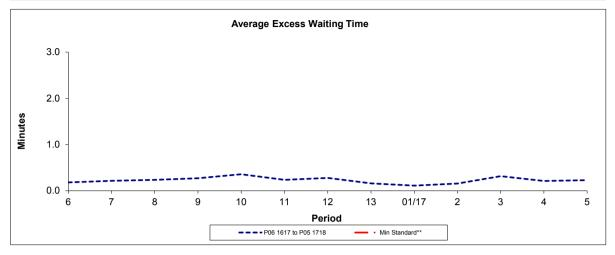


Period	6	7	8	9	10	11	12	13	01/17	2	3	4	5
P06 1617 to P05 1718	0.51	0.72	0.58	0.57	0.38	0.58	0.42	0.30	0.38	0.44	0.56	0.47	0.43

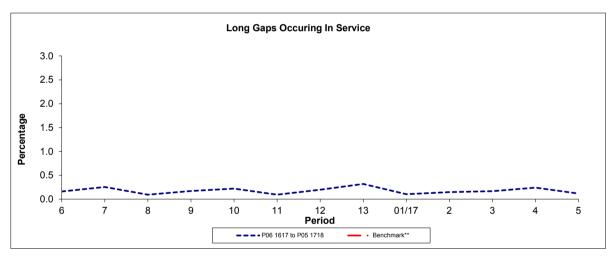


Period	6	7	8	9	10	11	12	13	01/17	2	3	4	5
P06 1617 to P05 1718	1.33	1.28	1.43	1.45	0.34	0.77	0.23	0.30	0.32	0.65	0.68	0.67	0.13





Period	6	7	8	9	10	11	12	13	01/17	2	3	4	5
P06 1617 to P05 1718	0.18	0.21	0.24	0.27	0.36	0.23	0.28	0.16	0.11	0.16	0.31	0.21	0.23
Min Standard**													



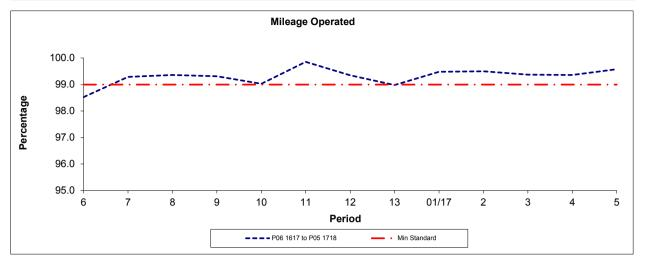
Period	6	7	8	9	10	11	12	13	01/17	2	3	4	5
P06 1617 to P05 1718	0.2	0.3	0.1	0.2	0.2	0.1	0.2	0.3	0.1	0.1	0.2	0.2	0.1
Benchmark**													

Note:

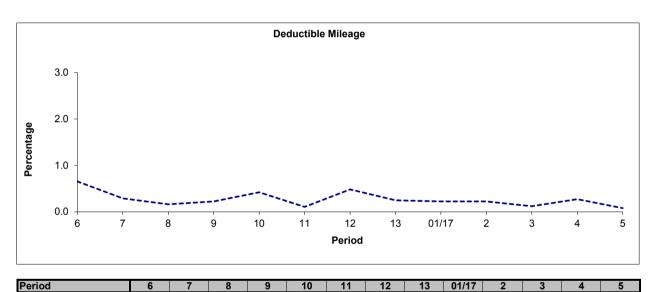
Reliability is actual performance under full iBus (4 weeks data).

^{**}A Minimum Standard of 86.0% On Time and Benchmark of 0.0% Early Running apply under the new contract.

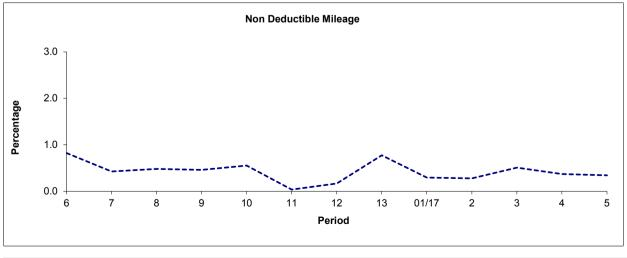
PART B - PERFORMANCE STATISTICS Route N134



Period	6	7	8	9	10	11	12	13	01/17	2	3	4	5
P06 1617 to P05 1718	98.52	99.29	99.36	99.31	99.03	99.86	99.35	98.98	99.48	99.50	99.37	99.36	99.58
Min Standard	99.00	99.00	99.00	99.00	99.00	99.00	99.00	99.00	99.00	99.00	99.00	99.00	99.00



				Na. D	4!!. !								
P06 1617 to P05 1718	0.65	0.29	0.16	0.22	0.42	0.11	0.48	0.25	0.22	0.22	0.12	0.27	0.08



Period	6	7	8	9	10	11	12	13	01/17	2	3	4	5
P06 1617 to P05 1718	0.82	0.43	0.48	0.46	0.56	0.04	0.17	0.77	0.30	0.28	0.51	0.37	0.34

ROUTE 134 - FULL IBUS RESULTS BY TIME OF DAY QUARTER 2 16/17 TO QUARTER 1 17/18 (25/06/16 TO 23/06/17)

MONDAY - FRIDAY

Time Range	Expected Buses	Observed Buses	Observed Buses (%)	SWT (mins)	EWT (mins)	AWT (mins)	Probability of Waiting < 10 mins (%)	of waiting		Probability of Waiting > 30 mins (%)	Long Gaps (%)	Maximum Gap (mins)
05:00 - 07:00	32,469	31,712	97.7	4.76	0.65	5.40	90.4	9.5	0.2	0.0	0.6	28
07:00 - 10:00	127,353	125,198	98.3	3.23	0.87	4.10	94.4	5.3	0.2	0.0	2.1	45
10:00 - 13:00	116,059	114,177	98.4	3.47	0.91	4.38	93.2	6.6	0.2	0.1	1.7	50
13:00 - 16:00	120,555	117,978	97.9	3.31	1.04	4.34	93.0	6.6	0.3	0.1	2.3	48
16:00 - 19:00	134,189	132,879	99.0	2.99	1.18	4.16	93.4	6.3	0.3	0.0	3.7	50
19:00 - 22:00	117,729	116,567	99.0	3.41	1.02	4.43	92.2	7.6	0.2	0.0	2.4	53
22:00 - 24:00	50,129	50,133	100.0	4.72	1.16	5.88	84.2	14.8	1.0	0.0	1.7	56
All Locations Summary	698,483	688,644	98.6	3.37	1.00	4.37	92.9	6.8	0.3	0.0	2.4	56

SATURDAY

Time Range	Expected Buses	Observed Buses	Observed Buses (%)	SWT (mins)	EWT (mins)	AWT (mins)	Probability of Waiting < 10 mins (%)	of waiting		Probability of Waiting > 30 mins (%)	Long Gaps (%)	Maximum Gap (mins)
05:00 - 07:00	4,785	4,786	100.0	6.84	0.47	7.30	79.7	19.5	0.8	0.0	0.8	30
07:00 - 10:00	21,137	20,766	98.2	4.39	0.61	5.00	90.8	9.0	0.2	0.0	0.4	34
10:00 - 13:00	26,519	26,267	99.0	3.40	0.75	4.15	94.9	5.0	0.2	0.0	1.4	55
13:00 - 16:00	26,445	26,081	98.6	3.39	1.05	4.45	92.6	6.8	0.4	0.1	2.5	52
16:00 - 19:00	27,211	26,717	98.2	3.34	0.92	4.27	93.8	6.0	0.2	0.0	1.9	37
19:00 - 22:00	25,421	24,922	98.0	3.57	1.26	4.83	89.2	10.0	0.6	0.1	3.4	55
22:00 - 24:00	11,171	11,057	99.0	4.79	1.73	6.52	79.2	17.8	2.6	0.4	3.7	44
All Locations Summary	142,689	140,596	98.5	3.69	0.96	4.65	91.6	7.9	0.4	0.1	2.1	55

SUNDAY AND BANK HOLIDAYS

Time Range	Expected Buses	Observed Buses	Observed Buses (%)	SWT (mins)	EWT (mins)	AWT (mins)	Probability of Waiting < 10 mins (%)	of waiting		Probability of Waiting > 30 mins (%)	Long Gaps (%)	Maximum Gap (mins)
05:00 - 07:00	4,292	4,343	101.2	7.49	0.28	7.76	73.5	25.6	0.9	0.0	0.8	35
07:00 - 10:00	15,969	15,760	98.7	5.94	0.49	6.43	79.7	19.7	0.5	0.0	0.1	39
10:00 - 13:00	23,963	23,863	99.6	3.86	0.73	4.59	92.9	7.0	0.1	0.0	0.7	42
13:00 - 16:00	24,416	24,191	99.1	3.78	0.81	4.59	92.8	7.1	0.1	0.0	1.0	33
16:00 - 19:00	24,773	24,472	98.8	3.73	0.73	4.46	93.9	6.0	0.1	0.0	0.9	33
19:00 - 22:00	22,120	21,867	98.9	4.09	0.87	4.95	89.6	10.0	0.4	0.0	1.3	33
22:00 - 24:00	10,737	10,823	100.8	4.96	0.71	5.67	87.4	12.3	0.3	0.0	0.3	34
All Locations Summary	126,270	125,319	99.2	4.20	0.73	4.93	90.5	9.2	0.2	0.0	0.8	42

ALL DAYS

Time Range	Expected Buses	Observed Buses	Observed Buses (%)	SWT (mins)	EWT (mins)	AWT (mins)	Probability of Waiting < 10 mins (%)	of waiting		Probability of Waiting > 30 mins (%)	Long Gaps (%)	Maximum Gap (mins)
05:00 - 07:00	41,546	40,841	98.3	5.16	0.60	5.76	88.1	11.6	0.3	0.0	0.6	35
07:00 - 10:00	164,459	161,724	98.3	3.46	0.83	4.29	93.4	6.4	0.2	0.0	1.9	45
10:00 - 13:00	166,541	164,307	98.7	3.51	0.86	4.37	93.4	6.4	0.2	0.0	1.6	55
13:00 - 16:00	171,416	168,250	98.2	3.38	1.01	4.39	92.9	6.7	0.3	0.1	2.2	52
16:00 - 19:00	186,173	184,068	98.9	3.10	1.10	4.21	93.5	6.2	0.3	0.0	3.2	50
19:00 - 22:00	165,270	163,356	98.8	3.51	1.04	4.55	91.4	8.2	0.3	0.0	2.5	55
22:00 - 24:00	72,037	72,013	100.0	4.76	1.21	5.97	83.7	15.1	1.2	0.1	1.9	56
All Locations Summary	967,442	954,559	98.7	3.49	0.97	4.46	92.5	7.2	0.3	0.0	2.2	56

ROUTE N134 - FULL IBUS RESULTS BY TIME OF DAY QUARTER 2 16/17 TO QUARTER 1 17/18 (25/06/16 TO 23/06/17)

MONDAY - FRIDAY

Time Range	Expected Buses		Observed Buses (%)	-	EWT (mins)	AWT (mins)	Probability of Waiting < 10 mins (%)	of Waiting	Probability of Waiting 20-	Probability of Waiting > 30 mins (%)	(%)	Maximum Gap (mins)
00:00 - 05:00	82,727	82,452	99.7	7.50	0.16	7.66	68.5	30.7	0.7	0.1	0.2	47
All Locations Summary	82,727	82,452	99.7	7.50	0.16	7.66	68.5	30.7	0.7	0.1	0.2	47

SATURDAY

Time Range	Expected Buses		Observed Buses (%)	SWT (mins)	EWT (mins)	AWT (mins)	of Maiting <	10.20 mine	Waiting 20-	Probability of Waiting > 30 mins (%)	(%)	Maximum Gap (mins)
00:00 - 05:00	22,928	22,870	99.7	6.17	0.28	6.45	80.0	19.5	0.4	0.0	0.1	32
All Locations Summary	22,928	22,870	99.7	6.17	0.28	6.45	80.0	19.5	0.4	0.0	0.1	32

SUNDAY AND BANK HOLIDAYS

Time Range	Expected Buses		Observed Buses (%)	SWT (mins)	EWT (mins)		Probability of Waiting < 10 mins (%)	10 20 mine		Probability of Waiting > 30 mins (%)	(9/-)	Maximum Gap (mins)
00:00 - 05:00	21,785	21,753	99.9	6.17	0.34	6.51	79.5	19.9	0.5	0.1	0.2	37
All Locations Summary	21,785	21,753	99.9	6.17	0.34	6.51	79.5	19.9	0.5	0.1	0.2	37

ALL DAYS

Time Range	Expected Buses		Observed Buses (%)	SWT (mins)	EWT (mins)	AWT (mins)	Probability of Waiting < 10 mins (%)	10-20 mine	I Waiting 20-	of Waiting >	(%)	Maximum Gap (mins)
00:00 - 05:00	127,440	127,075	99.7	6.89	0.23	7.11	73.7	25.6	0.6	0.1	0.2	47
All Locations Summary	127,440	127,075	99.7	6.89	0.23	7.11	73.7	25.6	0.6	0.1	0.2	47

Route: 134/N134

Service change: 46177 Date: 01/04/2017 TRANCHE 633
Tottenham Court Road Two-Way

Reason for Issue Reallocated from HT garage

QSI Points are highlighted.

Timing Point Code Stop Number Stop Name Metres Millo NTFYHR 28900 North Finchley Bus Station 9934 North Finchley High Road 153 0.1 9936 Grove Road 331 0.2 9940 Lewes Road 211 0.3 FBARTH 9944 Colney Hatch Lane 324 0.2 20146 Hillside Avenue 196 0.1 CHLNTS 19541 North Circular Road 485 0.3 19607 Pembroke Road / St Peters Church 387 0.3 19607 Pembroke Road / St Peters Church 387 0.3 19607 Pembroke Road / St Peters Church 387 0.2 19607 Pembroke Road / St Peters Church 387 0.3 MHILBYS 1148 Queens Avenue 194 0.3 19605 Fortis Green Road 297 0.3 8P2597 Cranley Gardens 168 0.3 987943 Woodside Avenue 199 0.3	
9934 North Finchley High Road 153 0.1	ès
P9936 Grove Road 331 0.2	
P9938	0
P940	1
FBARTH 9944 Colney Hatch Lane 324 0.2 19610 Friem Barnet Road 217 0.1 20146 Hillside Avenue 196 0.3 20146 Hillside Avenue 196 0.3 7520 Cromwell Road 315 0.2 19607 Pembroke Road /St Peters Church 387 0.2 BP083 Alexandra Park Road 458 0.2 BP083 Alexandra Park Road 458 0.2 HILLBYS 1148 Queens Avenue 194 0.1 19605 Fortis Green Road 297 0.1 19604 Onslow Gardens 249 0.3 19604 Onslow Gardens 249 0.3 BP3116 Highgate Wood 263 0.3 HIGHSN 9431 Highgate Station 311 0.1 HIGHSN 9431 Highgate Station 231 0.3 1909 Northwood Avenue 282 0.3 1909 Northwood Av	5
19610	3
20146	0
CHLNTS 19541 North Circular Road 485 0.3 7520 Cromwell Road 315 0.2 19607 Pembroke Road / St Peters Church 387 0.2 1307 Wilton Road 237 0.3 BP083 Alexandra Park Road 458 0.3 1145 Muswell Hill 541 0.3 MHILBYS 1148 Queens Avenue 194 0.1 19605 Fortis Green Road 297 0.3 9443 Woodside Avenue 199 0.3 8P2597 Cranley Gardens 168 0.3 19604 Onslow Gardens 249 0.3 1143 Wood Lane / Highgate Station 311 0.3 HIGHSN 9431 Highgate Station 203 0.3 11860 Southwood Avenue 282 0.3 1999 Northwood Road 277 0.3 ARCHJR 33985 Archway Station 533 0.3 JNRDPG 11419 <td>3</td>	3
7520	2
19607 Pembroke Road / St Peters Church 387 0.2	0
1307 Wilton Road 237 0.1	0
BP083	4
MHILBYS	5
MHILBYS 1148 Queens Avenue 194 0.0 19605 Fortis Green Road 297 0.1 9443 Woodside Avenue 199 0.1 8P2597 Cranley Gardens 168 0.1 19604 Onslow Gardens 249 0.3 8P3116 Highgate Wood 263 0.1 1143 Wood Lane / Highgate Station 311 0.1 HIGHSN 9431 Highgate Station 203 0.3 10860 Southwood Avenue 282 0.3 1999 Northwood Road 277 0.3 9861 Waterlow Road 367 0.2 ARCHJR 33985 Archway Station 533 0.3 JNRDPG 11419 Pemberton Gardens 329 0.3 AHTT Tufnell Park Station 265 0.3 11413 Lady Somerset Road 322 0.3 KENTSN 1078 Kentish Town Station 263 0.3 KENTSN	8
19605 Fortis Green Road 297 0.1	4
9443 Woodside Avenue 199 0.1	2
BP 2597 Cranley Gardens 168 0.1	8
19604	2
BP3116	0
1143 Wood Lane Highgate Station 311 0.1	5
HIGHSN	6
10860 Southwood Avenue 282 0.1	9
1909 Northwood Road 277 0.0	3
Page Page	8
Page Page	7
ARCHJR 33985 Archway Station 533 0.3 JNRDPG 11419 Pemberton Gardens 329 0.2 11417 Monnery Road 267 0.1 4717 Tufnell Park Station 265 0.1 11413 Lady Somerset Road 322 0.2 11409 Fortess Walk 262 0.3 KENTSN 1078 Kentish Town Station 263 0.3 11392 Kentish Town Post Office 223 0.3 669 Kentish Town Road / Prince Of Wales Road 261 0.3 2675 Royal College Street 192 0.3 CDTNSN 324 Camden Town Station 308 0.3	5
JNR DPG	3
11417 Monnery Road 267 0.1	3
A717	0
A717	7
11409 Fortess Walk 262 0.1	
KENTS N 1078 Kentish Town Station 263 0.1 11392 Kentish Town Post Office 223 0.1 669 Kentish Town Road / Prince Of Wales Road 261 0.1 2675 Royal College Street 192 0.1 33096 Camden Gardens 272 0.1 CDTNSN 324 Camden Town Station 308 0.1	0
KENTS N 1078 Kentish Town Station 263 0.1 11392 Kentish Town Post Office 223 0.1 669 Kentish Town Road / Prince Of Wales Road 261 0.1 2675 Royal College Street 192 0.1 33096 Camden Gardens 272 0.1 CDTNSN 324 Camden Town Station 308 0.1	6
11392 Kentish Town Post Office 223 0.1	
669 Kentish Town Road / Prince Of Wales Road 261 0.1 2675 Royal College Street 192 0.1 33096 Camden Gardens 272 0.1 CDTNSN 324 Camden Town Station 308 0.1	
2675 R oyal College S treet 192 0.1 33096 Camden Gardens 272 0.1 CDTNSN 324 Camden Town S tation 308 0.1	
33096 Camden Gardens 272 0.1 CDTNSN 324 Camden Town Station 308 0.1	
CDTNSN 324 Camden Town Station 308 0.1	
MNCRSN 33291 Mornington Crescent Station 547 0.3	
1277 Silverdale 365 0.2	
1275 R obert Street 221 0.1 WARRST 33549 Warren Street Station / Euston Road 339 0.2	
TCTRSG BP4925 St Giles High Street	
Total Route Mileage - Out Direction 14069 8.7	4
Metres Mili	25

		BACK DIRECTION		
Timing Point	Stop			
Code	Number	Stop Name	Metres	Miles
TCTRSG	BP4925	St Giles High Street		
WARRST		Warren Street Station		
WARRSI	25069	Hampstead Road / Drummond Street		
	1276	R obert Street	146	0.09
	1278	S ilverdale	383	0.09
MNCRSN	14639	Mornington Crescent Station	367	0.24
WINCKSIN	BP765	Camden High Street	255	0.16
	34182	Camden Town Station	234	0.15
CDTNSN	20407	Camden Town / Kentish Town Road	231	0.14
CDINGN	2674	Hawley Road	244	0.15
	668	Prince Of Wales Road	443	0.28
	11391	Kentish Town Post Office	315	0.20
KENTSN	1077	Kentish Town Station	292	0.18
KENTSN	11408	Fortess Walk	236	0.15
	11412	Lady Somerset Road	187	0.13
	79	Tufnell Park Station	150	0.09
	BP1345	Junction Road	194	0.12
	11416	Monnery Road	203	0.13
JNRDPG	11420	Pemberton Gardens	272	0.17
ARCHJR	526	Archway Station / Junction Road	345	0.21
	9862	Waterlow Road	546	0.34
	9864	Langdon Park Road	434	0.27
	1908	Northwood Road	276	0.17
HIGHSN	9432	Highgate Station	389	0.24
	1142	Wood Lane / Highgate Station	270	0.17
	BP3230	Highgate Wood	335	0.21
	19603	Onslow Gardens	302	0.19
	9444	Cranley Gardens	235	0.15
	15599	Fortis Green Road	347	0.22
MHILBYS	1147	Muswell Hill	267	0.17
	1146	Queens Avenue	136	0.08
	80010	Meadow Drive	278	0.17
	1910	Alexandra Park Road	255	0.16
	1306	Wilton Road	362	0.22
	19606	Pembroke Road / St Peters Church	347	0.22
	7521	Hampden Road	211	0.13
CHLNTS	19608	North Circular Road	468	0.29
	29919	Firs Avenue	180	0.11
	20145	Hillside Avenue	377	0.23
	19609	Friern Barnet Road	181	0.11
FBARTH	9945	C olney Hatch Lane	108	0.07
	9941	Summers Lane	281	0.17
	9939	C rescent Way	193	0.12
	9937	Woodhouse College	176	0.11
	9935	C hurchfield Avenue	342	0.21
	9933	North Finchley High Road	173	0.11
NTFYBL	BP3223	Tally Ho Corner	336	0.21
		Total Route Mileage - Back Direction	13824	8.59
			Metres	Miles

MINI SERVICE SPECIFICATION

Route Number	134 & N134		
Terminus Points	North Finchley, Tally Ho Corner and Warren		
	Street Station		
Minimum Performance Standard	Average Excess Wait Time - No more than 1.20		
- Route No. 134	minutes		
Extension Threshold	Average Excess Wait Time Threshold - 1.10		
- Route No. 134	minutes		
Minimum Operated Mileage	No less than 98%		
Standard - Route No. 134			
Departing On Time	Departing on Time - No less than 86%		
- Route No. N134			
Minimum Operated Mileage	No less than 99%		
Standard - Route No. N134			

Please supply details of resource and cost changes (in ITT Part 2B and Part 10 format). The return date will be notified in due course.

MINI SERVICE SPECIFICATION

- 1) MINI SERVICE SPEC ROUTE SPECIFICATION INFORMATION
- 2) NOTES
- 3) SCHEDULE REQUIREMENTS & PINCHPOINTS
- 4) OPERATIONAL CONSIDERATIONS
- 5) ROUTE RECORD, IBUS MILEAGE & QSI POINTS

2) NOTES

Proposed Changes:

To better match resource to demand the following alterations are proposed for introduction:

- Route Nos 134 & N134 are restructured to operate between North Finchley Tally Ho corner and Warren Street Station.
- The section of routeing between Tottenham Court Road and Warren Street Station is withdrawn.
- Please see Section 5 for a full list of streets traversed and standing arrangements.
- Please identify the cost of the Nightly element of this service separately.
- No other changes are proposed.
- The above proposals as well as the proposals specified for Route No. 14 are specified in order to provide a more efficient network of services and meet passenger demand in the Bloomsbury area.

3) SCHEDULE REQUIREMENTS & PINCHPOINTS

3.1) MONDAY TO FRIDAY SCHEDULE REQUIREMENTS & PINCHPOINTS

North Finchley, Tally Ho Corner to Warren			Warren Street Station to North Finchley,		
Street Station			Tally Ho Corner		
First departure no later than 0525.			First departure no later than 0615.		
0520 - 0600	Every 12 mini	utes	0610 - 0650	Every 12 min	utes
0601 - 0705	Every 8 mini	utes	0651 - 0750	Every 8 min	utes
0706 - 0805	Every 6 mini	utes	0751 - 0915	Every 6-7 m	inutes
				(9 buses per	hour)
0806 - 0930	Every 6-7 m	inutes	0916 - 1650	Every 8 min	utes
	(9 buses per l	(9 buses per hour)			
0931 - 1530	Every 8 minutes		1651 - 1750	Every 6 minutes	
1530 - 1830	Every 6-7 minutes		1751 - 1850	Every 6-7 minutes	
	(9 buses per l	nour)		(9 buses per	hour)
1831 - 2100	Every 8 mini	utes	1851 - 2205	Every 8 minutes	
2101 - 2325	Every 10 mini	utes	2206 - 0020	Every 10 minutes	
Last departure	no earlier than	2320.	Last departure no earlier than 0015.		
Pinchpoints					
Highgate	0730 - 0830	730 - 0830 6 minutes Highgate 0740 - 08		0740 - 0840	8 minutes
Station	0831 - 0900	7 minutes	Station	0841 - 0900	7 minutes
	1600 - 1730	7 minutes		1500 - 1650 8 minutes	
				1651 - 1750	6 minutes

3) SCHEDULE REQUIREMENTS & PINCHPOINTS - continued

3.2) SATURDAY AND GOOD FRIDAY SCHEDULE REQUIREMENTS & PINCHPOINTS

North Finchley, Tally Ho Corner to Warren			Warren Stree	t Station to No	rth Finchley,
Street Station			Tally Ho Corner		
First departure	no later than C)525.	First departure no later than 0615.		
0520 - 0555	Every 15 mini	utes	0610 - 0640	Every 15 mini	utes
0556 - 0655	Every 12 mini	utes	0641 - 0740	Every 12 mini	utes
0656 - 0755	Every 10 mini	utes	0741 - 0840	Every 10 minutes	
0756 - 2100	Every 8 minu	utes	0841 - 2205	Every 8 minutes	
2101 - 2325	Every 10 mini	utes	2206 - 0020	Every 10 mini	utes
Last departure	no earlier than	2330.	Last departure no earlier than 0015.		
Pinchpoints					
Highgate Station	0935 - 1100 8 minutes		Highgate Station	0930 - 1100	8 minutes

3.3) SUNDAY AND PUBLIC HOLIDAYS (EXCEPT GOOD FRIDAY AND CHRISTMAS DAY) SCHEDULE REQUIREMENTS & PINCHPOINTS

North Finchley, Tally Ho Corner to Warren			Warren Street Station to North Finchley,			
Street Station			Tally Ho Corner			
First departure	no later than C)525.	First departur	First departure no later than 0615.		
0520 - 0755	Every 15 minu	utes	0610 - 0840	Every 15 min	utes	
0756 - 0855	Every 12 minutes		0841 - 0940	Every 12 minutes		
0856 - 2325	Every 10 mini	utes	0941 - 0020	Every 10 minutes		
Last departure	no earlier than	2320.	Last departure no earlier than 0015.			
Pinchpoints						
Highgate	1000 - 1130	10 minutes	Highgate	1000 - 1130	10 minutes	
Station			Station			

Please identify the cost of the Boxing Day element of this service separately.

3.4) NIGHTLY

<u> </u>			
North Finchley, Tally Ho Corner to Warren	Warren Street Station to North Finchley,		
Street Station	Tally Ho Corner		
First departure no later than 2345.	First departure no later than 0040.		
2340 - 0510 Every 30 minutes	0035 - 0605 Every 30 minutes		
Last departure no earlier than 0505.	Last departure no earlier than 0600.		

Please identify the cost of the Nightly element of this service separately.

4) OPERATIONAL CONSIDERATIONS

4.1) Route No. 134 should interwork with Route No. N134 to form a seamless 24 hour service.

5) ROUTE RECORD, IBUS MILEAGE & QSI POINTS

- 5.1) ROUTE RECORD As per Busnet printout.
- 5.2) IBUS MILEAGE & QSI POINTS As per current print out.

Printed On: 13 March 2018 09:05:41

LONDON BUSES - ROUTE DESCRIPTION

ROUTE 134: North Finchley - University College Hospital (24 hour service)

Date of Structural Change: 15 September 2018.

Date of Service Change: 15 September 2018.

Reason for Issue: Central London Restructure.

STREETS TRAVERSED

<u>Towards University College Hospital:</u> North Finchley High Road, Woodhouse Road, Colney Hatch Lane, Muswell Hill Broadway, Muswell Hill Road, Archway Road, Junction Road, Fortess Road, Kentish Town Road, Camden Street, Camden Road, Bayham Street, Crowndale Road, Hampstead Road, Harrington Square, Hampstead Road, Euston Road.

<u>Towards North Finchley:</u> Euston Road, Gower Street, Grafton Way, Tottenham Court Road, Hampstead Road, Camden High Street, Kentish Town Road, Fortess Road, Junction Road, Highgate Hill, Tollhouse Way, Archway Road, Muswell Hill Road, Muswell Hill Broadway, Colney Hatch Lane, Woodhouse Road, Kingsway, Ballards Lane.

<u>AUTHORISED STANDS, CURTAILMENT POINTS, & BLIND DESCRIPTIONS</u>

Please note that only stands, curtailment points, & blind descriptions as detailed in this contractual document may be used.

NORTH FINCHLEY HIGH ROAD

Public offside stand for 4 buses on west side of High Road outside Tally Ho Public House commencing 20.7 metres south of lamp standard No. 151 and extending 44 metres north. Buses proceed from Ballards Lane via North Finchley High Road to stand, departing to North Finchley High Road. Set down in Ballards Lane, Stop Z2 (BP3223 - Tally Ho Corner, Last Stop on LOR: BP3223 - Tally Ho Corner) and pick up in North Finchley High Road, Stop E (28900 - North Finchley Bus Station, First Stop on LOR: 28900 - North Finchley Bus Station).

AVAILABILITY: At any time.

OPERATING RESTRICTIONS: No more than 3 buses on Route 134 should be

scheduled to stand at any one time.

MEAL RELIEFS: No meal relief vehicles to stand at any time. FERRY VEHICLES: No ferry vehicles to park on stand at any time.

BLIND DISPLAY: North Finchley.

OTHER INFORMATION: Toilet facilities available 24hrs.

FRIERN BARNET, WOODHOUSE ROAD (from UNIVERSITY COLLEGE HOSPITAL)

Public stand for 2 buses on south side of Woodhouse Road, commencing at rear of bus stop 9945 and extending 24 metres east.

Buses proceed from Woodhouse Road direct to stand, departing via Woodhouse Road and Circumnavigate Roundabout At Junction With Summers Lane to Woodhouse Road. Set down in Woodhouse Road, at Stop FL (9945 - Colney Hatch Lane, Last Stop on LOR: 9945 - Colney Hatch Lane) and pick up in Woodhouse Road, at Stop FW (9944 - Colney Hatch Lane, First Stop on LOR: 9944 - Colney Hatch Lane).

AVAILABILITY: At any time.

OPERATING RESTRICTIONS: Unscheduled curtailments only.

MEAL RELIEFS: No meal relief vehicles to stand at any time. FERRY VEHICLES: No ferry vehicles to park on stand at any time.

BLIND DISPLAY: Friern Barnet.

MUSWELL HILL BROADWAY

From North Finchley.

Buses proceed from Muswell Hill Broadway departing to Muswell Hill Broadway. Set down in Muswell Hill Broadway, at Stop B (1145 - Muswell Hill, Last Stop on LOR: 1145 - Muswell Hill) and pick up in Muswell Hill Broadway, at Stop A (1146 - Queens Avenue, First Stop on LOR: 1146 - Queens Avenue).

From University College Hospital.

Buses proceed from Muswell Hill Broadway departing to Muswell Hill Broadway. Set down in Muswell Hill Broadway, at Stop F (1147 - Muswell Hill, Last Stop on LOR: 1147 - Muswell Hill) and pick up in Muswell Hill Broadway, at Stop E (1148 - Queens Avenue, First Stop on LOR: 1148 - Queens Avenue).

AVAILABILITY: At any time.

OPERATING RESTRICTIONS: Turning Point Only - Buses must not stand

BLIND DISPLAY: Muswell Hill.

ALEXANDRA PARK, VICTORIA STAKES

Public stand for two buses on east side of Alexandra Palace Way, opposite Buckingham Lodge commencing 41 metres north of the centre of Priory Road and extending 19 metres north.

From North Finchley.

Buses proceed from Muswell Hill Broadway via Muswell Hill and Alexandra Palace Way to stand, departing via Alexandra Palace Way and Muswell Hill to Muswell Hill Broadway. Set down in Muswell Hill Broadway, at Stop B (1145 - Muswell Hill, Last Stop on LOR: 1145 - Muswell Hill) and pick up in Muswell Hill Broadway, at Stop A (1146 - Queens Avenue, First Stop on LOR: 1146 - Queens Avenue).

From University College Hospital.

Buses proceed from Muswell Hill Broadway via Muswell Hill and Alexandra Palace Way to stand, departing via Alexandra Palace Way and Muswell Hill to Muswell Hill Broadway. Set down in Muswell Hill Broadway, at Stop F (1147 - Muswell Hill, Last Stop on LOR: 1147 - Muswell Hill) and pick up in Muswell Hill Broadway, at Stop E (1148 - Queens Avenue, First Stop on LOR: 1148 - Queens Avenue).

AVAILABILITY: At any time.

OPERATING RESTRICTIONS: Unscheduled curtailments only

MEAL RELIEFS: No meal relief vehicles to stand at any time. FERRY VEHICLES: No ferry vehicles to park on stand at any time.

BLIND DISPLAY: Muswell Hill.

ARCHWAY STATION

From North Finchley.

Buses proceed from Junction Road via Vorley Road, Macdonald Road, Highgate Hill and Tollhouse Way departing to Archway Road. Set down in Junction Road, at Stop W (33985 - Archway Station ←), Last Stop on LOR: 33985 - Archway Station ←) and pick up in Archway Road, at Stop X (9862 - Waterlow Road, First Stop on LOR: 9862 - Waterlow Road).

From University College Hospital.

Buses proceed from Junction Road via St John's Way, Archway Road, Archway U Turn, Archway Road and St John's Way departing to Junction Road. Set down in Junction Road, at Stop U (526 - Archway Station ⋄, Last Stop on LOR: 526 - Archway Station ⋄) and pick up in Junction Road, at Stop W (33985 - Archway Station ⋄, First Stop on LOR: 33985 - Archway Station ⋄).

AVAILABILITY: At any time.

OPERATING RESTRICTIONS: Turning Point Only - Buses must not stand

BLIND DISPLAY: Archway.

KENTISH TOWN STATION (from UNIVERSITY COLLEGE HOSPITAL)

Buses proceed from Kentish Town Road via Highgate Road, Fortess Walk and Fortess Road departing to Kentish Town Road. Set down in Kentish Town Road, at Stop KF (1077 - Kentish Town Station *⇒* #, Last Stop on LOR: 1077 - Kentish Town Station *⇒* #) and pick up in Kentish Town Road, at Stop KE (1078 - Kentish Town Station *⇒* #, First Stop on LOR: 1078 - Kentish Town Station *⇒* #).

AVAILABILITY: At any time.

OPERATING RESTRICTIONS: Turning Point Only - Buses must not stand

BLIND DISPLAY: Kentish Town.

CAMDEN TOWN, CAMDEN GARDENS (from UNIVERSITY COLLEGE HOSPITAL)

Public stand for three buses on north side of Camden Gardens, commencing 3 metres west of Camden Street and extending 31 metres west to a point 3 metres east of Kentish Town Road.

Buses proceed from Kentish Town Road via Camden Gardens to stand, departing via Camden Gardens and Camden Street to Camden Road. Set down in Kentish Town Road, at Stop L (20407 - Kentish Town Road, Last Stop on LOR: 20407 - Kentish Town Road) and pick up in Camden Road, at Stop S (324 - Camden Town Station \Leftrightarrow , First Stop on LOR: 324 - Camden Town Station \Leftrightarrow).

AVAILABILITY: At any time.

OPERATING RESTRICTIONS: Unscheduled curtailments only.

MEAL RELIEFS: No meal relief vehicles to stand at any time. FERRY VEHICLES: No ferry vehicles to park on stand at any time.

BLIND DISPLAY: Camden Town.

CAMDEN TOWN, BAYHAM STREET (from North Finchley)

Public stand on east side of Bayham Street, commencing opposite the party wall of "The Laurel Tree"/AFCO 95-111 and extending 26 metres south.

Buses proceed from Camden Road via Bayham Street to stand, departing via Bayham Street and Pratt Street to Camden High Street. Set down in Camden Road, at Stop S (324 - Camden Town Station ⋄, Last Stop on LOR: 324 - Camden Town Station ⋄) and pick up in Camden High Street, at Stop Y (34182 - Camden Town Station ⋄, First Stop on LOR: 34182 - Camden Town Station ⋄).

AVAILABILITY: At any time.

OPERATING RESTRICTIONS: Unscheduled curtailments only.

MEAL RELIEFS: No meal relief vehicles to stand at any time. FERRY VEHICLES: No ferry vehicles to park on stand at any time.

BLIND DISPLAY: Camden Town.

MORNINGTON CRESCENT STATION (from North Finchley)

Public stand for two buses on east side (offside) of Hampstead Road, commencing 49 metres south of Harrington Square (north arm) and extending 26 metres south. Buses proceed from Harrington Square (East And South Sides) via Hampstead Road to stand, departing to Hampstead Road. Set down in Harrington Square, at Stop C (33291 - Mornington Crescent Station \Leftrightarrow) and pick up in Hampstead Road, at Stop A (14639 - Mornington Crescent Station \Leftrightarrow). First Stop on LOR: 14639 - Mornington Crescent Station \Leftrightarrow).

AVAILABILITY: At any time.

OPERATING RESTRICTIONS: Unscheduled curtailments only.

MEAL RELIEFS: No meal relief vehicles to stand at any time. FERRY VEHICLES: No ferry vehicles to park on stand at any time.

BLIND DISPLAY: Mornington Crescent.

WARREN STREET STATION, UNIVERSITY COLLEGE HOSPITAL

Public stand for four buses on nearside of slip road on south side of Euston Road between Tottenham Court Road and Gower Street, commencing 5 metres west of a point opposite lamp standard no. 301 extending 40 metres west.

Buses proceed from Euston Road direct to stand, departing to Euston Road. Set down in Euston Road, at stop Y (BP4515 - Warren Street Station \Leftrightarrow , Last Stop on LOR: 33549 - Warren Street Station \Leftrightarrow / Euston Road) and pick up in Euston Road, at stop Y (BP4515 - Warren Street Station \Leftrightarrow , First Stop on LOR: 8348 - Warren Street Station \Leftrightarrow).

AVAILABILITY: At any time.

OPERATING RESTRICTIONS: No more than 2 buses on Route 134 should be

scheduled to stand at any one time.

MEAL RELIEFS: No meal relief vehicles to stand at any time. FERRY VEHICLES: No ferry vehicles to park on stand at any time.

BLIND DISPLAY: Warren Street.

Metres

v2.0 - Mileage directly imported from Caesar North Finchley - University College Hospital

Route: 134/N134

Service change: 46177 Date: 01/04/2017

Reason for Issue

Reallocated from HT garage

QSI Points are highlighted.

OUT DIRECTION					
Timing Point	Stop	N		Miles	
Code	Number	Stop Name	Metres	Miles	
NTFYHR	28900	North Finchley Bus Station			
	9934	North Finchley High Road	153	0.10	
	9936	Grove Road	331	0.21	
	9938	Woodhouse College	242	0.15	
	9940	Lewes Road	211	0.13	
FBARTH	9944	C olney Hatch Lane	324	0.20	
	19610	Friern Barnet Road	217	0.13	
	20146	Hillside Avenue	196	0.12	
CHLNTS	19541	North Circular Road	485	0.30	
	7520	C romwell R oad	315	0.20	
	19607	Pembroke Road / St Peters Church	387	0.24	
	1307	Wilton R oad	237	0.15	
	BP083	Alexandra Park Road	458	0.28	
	1145	Muswell Hill	541	0.34	
MHILBYS	1148	Queens Avenue	194	0.12	
	19605	Fortis Green Road	297	0.18	
	9443	Woodside Avenue	199	0.12	
	BP2597	C ranley G ardens	168	0.10	
	19604	Onslow Gardens	249	0.15	
	BP3116	Highgate Wood	263	0.16	
	1143	Wood Lane / Highgate Station	311	0.19	
HIGHSN	9431	Highgate Station	203	0.13	
	10860	S outhwood Avenue	282	0.18	
	1909	Northwood Road	277	0.17	
	9863	Langdon Park Road	234	0.15	
	9861	Waterlow R oad	367	0.23	
ARCHJR	33985	Archway S tation	533	0.33	
JNRDPG	11419	Pemberton Gardens	329	0.20	
	11417	Monnery Road	267	0.17	
	4717	Tufnell Park Station	265	0.16	
	11413	Lady Somerset Road	322	0.20	
	11409	Fortess Walk	262	0.16	
KENTSN	1078	Kentish Town Station	263	0.16	
	11392	Kentish Town Post Office	223	0.14	
	669	Kentish Town Road / Prince Of Wales Roac	261	0.16	
	2675	R oyal C ollege S treet	192	0.12	
	33096	Camden Gardens	272	0.17	
CDTNSN	324	Camden Town Station	308	0.19	
	33260	P ratt S treet	353	0.22	
MNCRSN	33291	Mornington Crescent Station	547	0.34	
	1277	S ilverdale	365	0.23	
	1275	R obert S treet	221	0.14	
	33549	Warren Street Station / Euston Road	339	0.21	
WARRHP	BP4515	Warren Street Station			
		Total Route Mileage - Out Direction	12891	8.01	
			Metres	Miles	

BP4515	Warren S treet S tation		
	Total Route Mileage - Out Direction	12891	8.01
		Metres	Miles

Flanta a Bata	****	BACK DIRECTION		
Fiming Point Code	S top Number	Stop Name	Metres	Miles
WARRHP	BP4515	Warren Street Station		
	8348	Warren S treet S tation		
	25069	Hampstead Road / Drummond Street	232	0.14
	1276	R obert S treet	146	0.09
	1278	S ilverdale	383	0.24
MNCRSN	14639	Mornington Crescent Station	367	0.23
	BP765	C amden High S treet	255	0.16
	34182	Camden Town Station	234	0.15
CDTNSN	20407	Camden Town / Kentish Town Road	231	0.14
	2674	Hawley Road	244	0.15
	668	Prince Of Wales Road	443	0.28
	11391	Kentish Town Post Office	315	0.20
KENTSN	1077	Kentish Town Station	292	0.18
	11408	Fortess Walk	236	0.15
	11412	Lady Somerset Road	187	0.12
	79	Tufnell Park Station	150	0.09
	BP1345	Junction Road	194	0.12
	11416	Monnery R oad	203	0.13
JNRDPG	11420	Pemberton Gardens	272	0.17
ARCHJR	526	Archway Station / Junction Road	345	0.21
	9862	Waterlow Road	546	0.34
	9864	Langdon Park Road	434	0.27
	1908	Northwood Road	276	0.17
HIGHSN	9432	Highgate Station	389	0.24
	1142	Wood Lane / Highgate Station	270	0.17
	BP3230	Highgate Wood	335	0.21
	19603	Onslow Gardens	302	0.19
	9444	C ranley Gardens	235	0.15
	15599	Fortis Green Road	347	0.22
MHILBYS	1147	Muswell Hill	267	0.17
William	1146	Queens Avenue	136	0.08
	80010	Meadow Drive	278	0.17
	1910	Alexandra Park Road	255	0.16
	1306	Wilton Road	362	0.22
	19606	Pembroke Road / St Peters Church	347	0.22
	7521	Hampden Road	211	0.22
CHLNTS	19608	North Circular Road	468	0.13
CHENTS	29919	Firs Avenue	180	0.23
	29919	Hillside Avenue	377	0.11
	19609	Friern Barnet Road	181	0.23
FBARTH	9945	Colney Hatch Lane	108	0.11
FBARIN	9945		281	
		Summers Lane		0.17
	9939	C rescent Way	193	0.12
	9937	Woodhouse College	176	0.11
	9935	Churchfield Avenue	342	0.21
	9933	North Finchley High Road	173	0.11
NTFYBL	BP3223	Tally Ho Corner	336	0.21

Mileage in bold red font is a planning estimate & not an ibus calculation

CONTRACT SPECIFICATION

Tenders are requested for the following contract to operate a bus service.

Contract Defende	0007400
Contract Reference	QC37402
Route Number	134/N134
Terminus Points	North Finchley and Tottenham Court
	Road Station
Contract Basis	Incentivised
Commencement Date	4 th February 2012
Vehicle Type	87 capacity, dual door, double deck
	vehicles
Maximum Approved Dimensions	10.6 metres long and 2.55 metres wide
Advertising Rights	Operator
Sponsored Route	No
Minimum Performance Std - Route No. 134	Average Excess Wait Time - No more
	than 1.30 minutes
Extension Threshold - Route No. 134	Average Excess Wait Time Threshold -
	1.15 minutes
Minimum Operated Mileage - Route No. 134	No less than 98.00%
Departing on Time - Route No. N134	No less than 85.00%
Minimum Operated Mileage - Route No. N134	No less than 99.00%

Tender Return Date: later than 12 o'clock on 7 February 2011

SERVICE SPECIFICATION

CONTENTS

- 1) NOTES
- 2) SCHEDULE REQUIREMENTS & PINCHPOINTS
- 3) QSI POINTS & MILEAGE
- 4) OPERATIONAL CONSIDERATIONS
- 5) CURRENT PERFORMANCE, ROUTE RECORD & IBUS MILEAGE

1) NOTES

Proposed Changes:

At this time, no changes are proposed to the existing service for introduction prior to the commencement of the new Route Agreement for Route No. 134 & N134.

Tenderers should note that the following alterations (subject to consultation) are proposed as part of this Service Specification for introduction with the new Route Agreement:

- The Mondays to Fridays AM and PM peak flow journeys are withdrawn. The short working journeys between Archway and Tottenham Court Road are withdrawn.
- All unspecified short working journeys are withdrawn
- The designation Route No. N134 is used for contractual purposes only. This service will be marketed as Route No. 134. This includes all publicity, including destination blind displays.
- Tenderers must identify the cost of the Nightly element of this service separately.

2) SCHEDULE REQUIREMENTS & PINCHPOINTS

2.1) MONDAY TO FRIDAY SCHEDULE REQUIREMENTS & PINCHPOINTS

North Finchley to Tottenham Court Road Station			Tottenham Court Road Station to North Finchley		
First departure no later than 0525.			First departure no later than 0610.		
0520 - 0600	Every 12 minu	ıtes	0605 - 0645	Every 12 minu	ıtes
0601 - 0645	Every 7-8 mi	nutes (8	0646 - 0745	Every 7-8 mi	nutes (8
	buses per hou	ır)		buses per hou	ır)
0646 - 0840	Every 5 minu	ıtes	0746 - 0900	Every 5 minu	ıtes
0841 - 1500	Every 6 minu	ıtes	0901 - 1500	Every 6 minu	ıtes
1501 - 1800	Every 5 minu	ıtes	1501 - 1830	Every 5 minutes	
1801 - 1900	Every 6 minutes		1831 - 1930	Every 6 minutes	
1901 - 2100	Every 7-8 minutes (8		1931 - 2200	Every 7-8 mi	nutes (8
	buses per hour)			buses per hou	ır)
2101 - 2315	Every 10 minu	ıtes	2201 - 0005	Every 10 minι	ıtes
Last departure	no earlier than	2310.	Last departure no earlier than 2400.		
Pinchpoints					
Kentish Town	0730 - 0900	5 minutes	Highgate	0735 - 0815	8 minutes
Station	1500 - 1535	6 minutes	Station,	0816 - 0900	5 minutes
	1536 - 1630	5 minutes	Woodman	1500 - 1545	6 minutes
				1546 - 1630	5 minutes

2.2) SATURDAY AND GOOD FRIDAY SCHEDULE REQUIREMENTS & PINCHPOINTS

North Finchley to Tottenham Court Road Station			Tottenham Court Road Station to North Finchley		
First departure no later than 0525.			First departure no later than 0610.		
0520 - 0555	Every 15 minutes		0605 - 0635	Every 15 minutes	
0556 - 0655	Every 12 minutes	,	0636 - 0735	Every 12 min	utes
0656 - 0755	Every 10 minutes	}	0736 - 0835	Every 10 min	utes
0756 - 0900	Every 7-8 minutes (8		0836 - 0935	Every 7-8 minutes (8	
	buses per hour)			buses per hour)	
0901 - 1900	Every 6 minutes		0936 - 1930	Every 6 minutes	
1901 - 2100	Every 7-8 minute	es (8	1931 - 2200	Every 7-8 minutes (8	
	buses per hour)			buses per ho	ur)
2101 - 2315	Every 10 minutes	}	2201 - 0005	Every 10 minutes	
Last departure	no earlier than 23	10.	Last departure no earlier than 2400.		
Pinchpoints	Pinchpoints				
Kentish Town	0935 - 1100 6 minutes		Highgate	0930 - 1005	8 minutes
Station			Station, Woodman	1006 - 1100	6 minutes

2) SCHEDULE REQUIREMENTS & PINCHPOINTS - continued

2.3) SUNDAY AND PUBLIC HOLIDAY SCHEDULE REQUIREMENTS & PINCHPOINTS

North Finchley	to Tottenham	Court Road	Tottenham Court Road Station to North					
Station			Finchley					
First departure no later than 0525.			First departure no later than 0610.					
0520 - 0755	Every 15 minutes		0605 - 0835	Every 15 minutes				
0756 - 0855	Every 12 minu	utes	0836 - 0935	Every 12 minutes				
0856 - 0955	Every 7-8 mi	nutes (8	0936 - 1035	Every 7-8 minutes (8 buses per hour)				
	buses per hou	ır)						
0956 - 1900	Every 6-7 mi	nutes (9	1036 - 1930	Every 6-7 minutes (9				
	buses per hour)			buses per hour)				
1901 - 1930	Every 7-8 minutes (8 buses per hour)		1931 - 2030	Every 7-8 minutes (8 buses per hour)				
1931 - 2315	Every 10 minutes		2031 - 0005	Every 10 minutes				
Last departure	no earlier than	2310.	Last departure no earlier than 2400.					
Pinchpoints								
Kentish Town	1005 - 1030	8 minutes	Highgate	1005 - 1105	8 minutes			
Station	1031 - 1130	7 minutes	Station, Woodman	1106 - 1130	7 minutes			

2.4) BOXING DAY SCHEDULE REQUIREMENTS & PINCHPOINTS

North Finchley to Tottenham Court Road Station			Tottenham Court Road Station to North Finchley					
First departure no later than 0755.			First departure no later than 0835.					
0750 - 0855	Every 12 minutes		0830 - 0935	Every 12 minutes				
0856 - 0955	Every 7-8 mi	nutes (8	0936 - 1035	Every 7-8 minutes (8				
	buses per hou	ır)		buses per hour)				
0956 - 1900	Every 6-7 mi	nutes (9	1036 - 1930	Every 6-7 m	inutes (9			
	buses per hour)			buses per hour)				
1901 - 1930	Every 7-8 minutes (8 buses per hour)		1931 - 2030	1931 - 2030 Every 7-8 minutes (8 buses per hour)				
1931 - 2315	Every 10 minutes		2031 - 0005	Every 10 minutes				
Last departure no earlier than 2310.			Last departure no earlier than 2400.					
Pinchpoints								
Kentish Town	1005 - 1030	8 minutes	Highgate	1005 - 1105	8 minutes			
Station	1031 - 1130	7 minutes	Station, Woodman	1106 - 1130	7 minutes			

2) SCHEDULE REQUIREMENTS & PINCHPOINTS – continued

2.5) SUNDAY NIGHTS/MONDAY MORNINGS TO THURSDAY NIGHTS/FRIDAY MORNINGS

North Finchley to Tottenham Court Road	Tottenham Court Road Station to North
Station	Finchley
First departure no later than 2330.	First departure no later than 0015.
2325 - 0520 Every 15 minutes	0010 - 0605 Every 15 minutes
Last departure no earlier than 0515.	Last departure no earlier than 0600.

2.6) FRIDAY NIGHTS/SATURDAYS MORNINGS TO SATURDAYS NIGHTS/SUNDAYS MORNINGS

North Finchley to Tottenham Court Road	Tottenham Court Road Station to North
Station	Finchley
First departure no later than 2325.	First departure no later than 0015.
2320 - 0415 Every 12 minutes	0010 - 0515 Every 12 minutes
0416 - 0520 Every 15 minutes	0516 - 0605 Every 15 minutes
Last departure no earlier than 0515.	Last departure no earlier than 0600.

Tenderers must identify the cost of the Nightly element of this service separately.

3) QSI POINTS & MILEAGE

It is intended Route No. 134 will have 128 surveys per quarter at the following locations:

QSI POINTS	
Towards Tottenham Court Road Station	Towards North Finchley
North Finchley	Tottenham Court Road
Friern Barnet	Camden Town
Muswell Hill	Archway
Camden Town	Muswell Hill
MILEAGE: See Attached iBus Sheets	

\$ This location observed simultaneously in both directions - counted as two surveys.

It is unlikely that the minimum number of QSI surveys for Threshold measurement will be conducted on Route No. N134 at present. However, this may change at a later date when a Threshold figure may be published.

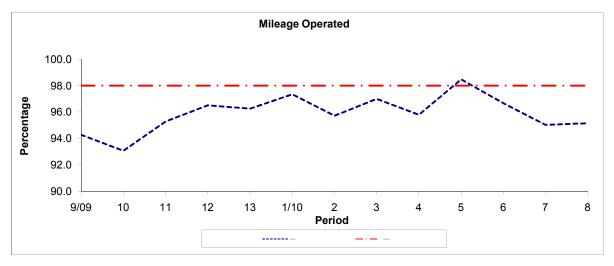
4) OPERATIONAL CONSIDERATIONS

- 4.1) Route No. 134 & N134 can suffer unpredictable traffic delays in the Camden Town, Euston and Bloomsbury areas.
- 4.2) Football matches and events at Emirates Stadium can also cause traffic congestion in the Archway Station/Junction Road area.
- 4.3) Signalling enhancements on the London Underground Northern Line are due to be completed in 2012. The effect of these changes on loadings will be monitored.
- 4.4) Crossrail will connect the City, Canary Wharf, the West End and Heathrow Airport to commuter areas east and west of the capital. Major construction of the railway began in 2010, with services expected to commence in 2018. The construction impacts of Crossrail could affect Route No. 134 & N134 and it is anticipated that some passenger demand for Route No. 134 & N134 would shift to this line when it opens. Route No. 134 & N134 will be reviewed closer to the opening date.
- 4.5) As part of the Crossrail redevelopment a link road has been built between Charing Cross Road and St Giles High Street. Route No. 134 will be diverted via the link road when Crossrail work starts at the junction of Charing Cross Road and Andrew Borde Street. It will stand at Earnshaw Street turning left into New Oxford Street, instead of its current location on St Giles High Street.
- 4.6) The 2012 Olympic Games open on Friday 27th July and close on Sunday 12th August. The 2012 Paralympic Games start on Wednesday 29th August and close on Sunday 9th September. The Games will result in additional passenger demand across the network, requiring additional capacity on some routes. There will also be a number of road closures in the event areas resulting in route diversions. Operators should be aware there will be implications to them during this time. Full details and any extra resource required will be negotiated with the operator at a later date.

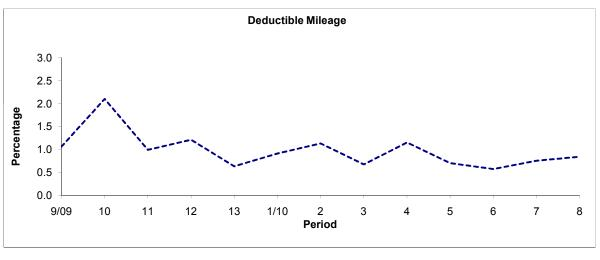
5) CURRENT PERFORMANCE, ROUTE RECORD & IBUS MILEAGE

- 5.1) CURRENT PERFORMANCE As per current print out.
- 5.2) ROUTE RECORD
 As per Busnet Printout.
- 5.3) IBUS MILEAGE
 As per current print out.

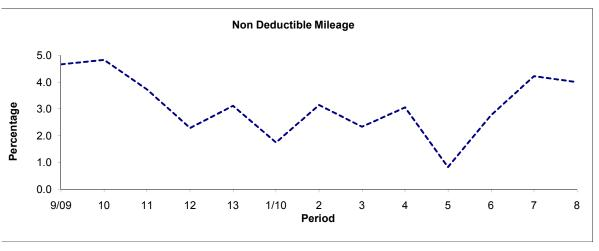
PART B - PERFORMANCE STATISTICS Route 134



Period	9/09	10	11	12	13	1/10	2	3	4	5	6	7	8
2009/2010	94.27	93.06	95.28	96.50	96.25	97.34	95.72	96.99	95.79	98.47	96.66	95.02	95.15
Min Standard	98.00	98.00	98.00	98.00	98.00	98.00	98.00	98.00	98.00	98.00	98.00	98.00	98.00



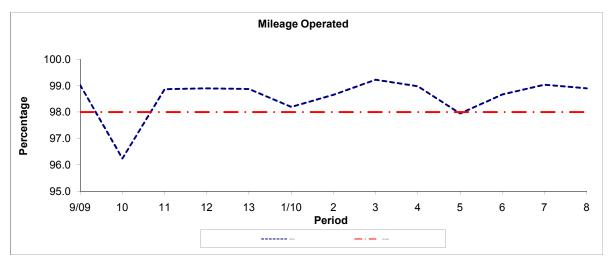
Period	9/09	10	11	12	13	1/10	2	3	4	5	6	7	8
2009/2010	1.06	2.10	0.99	1.21	0.63	0.91	1.13	0.67	1.15	0.70	0.57	0.75	0.84



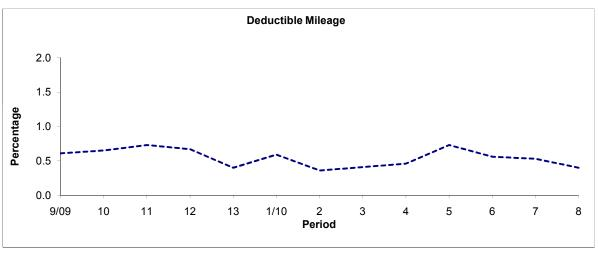
Period	9/09	10	11	12	13	1/10	2	3	4	5	6	7	8
2009/2010	4.67	4.84	3.73	2.29	3.12	1.75	3.15	2.34	3.06	0.83	2.77	4.23	4.01

Note: Mileage is based on 4 weeks data

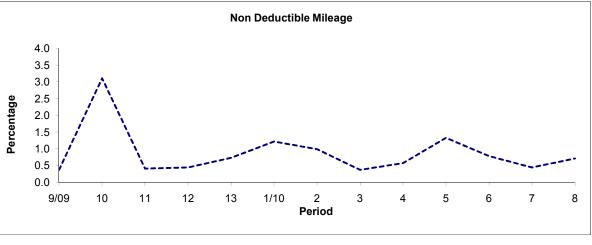
PART B - PERFORMANCE STATISTICS Route N134



Period	9/09	10	11	12	13	1/10	2	3	4	5	6	7	8
2009/2010	99.02	96.24	98.86	98.89	98.87	98.19	98.65	99.22	98.97	97.94	98.66	99.03	98.89
Min Standard	98.00	98.00	98.00	98.00	98.00	98.00	98.00	98.00	98.00	98.00	98.00	98.00	98.00

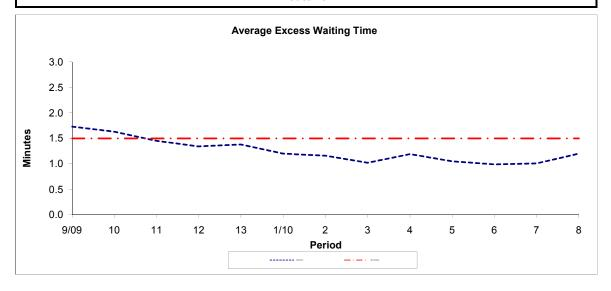


Period	9/09	10	11	12	13	1/10	2	3	4	5	6	7	8
2009/2010	0.61	0.65	0.73	0.67	0.40	0.59	0.36	0.41	0.46	0.73	0.56	0.53	0.40

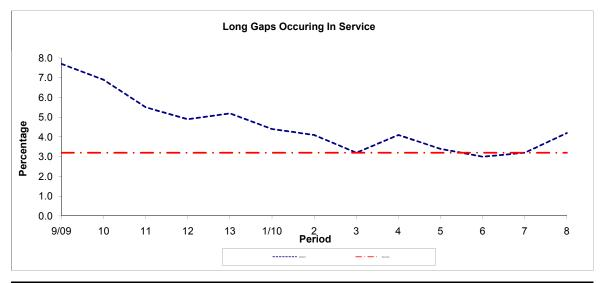


Period	9/09	10	11	12	13	1/10	2	3	4	5	6	7	8
2009/2010	0.37	3.11	0.41	0.44	0.73	1.22	0.99	0.37	0.57	1.33	0.78	0.44	0.71

PART B - PERFORMANCE STATISTICS Route 134



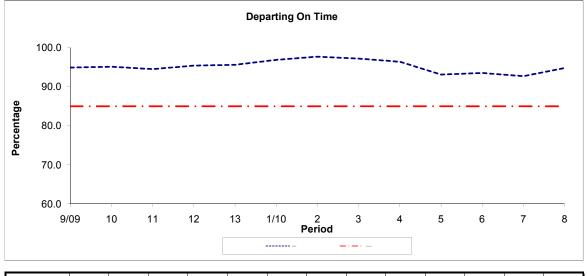
Period	9/09	10	11	12	13	1/10	2	3	4	5	6	7	8
2009/2010	1.73	1.63	1.45	1.34	1.38	1.20	1.16	1.02	1.19	1.05	0.99	1.01	1.20
Min Standard	1.50	1.50	1.50	1.50	1.50	1.50	1.50	1.50	1.50	1.50	1.50	1.50	1.50



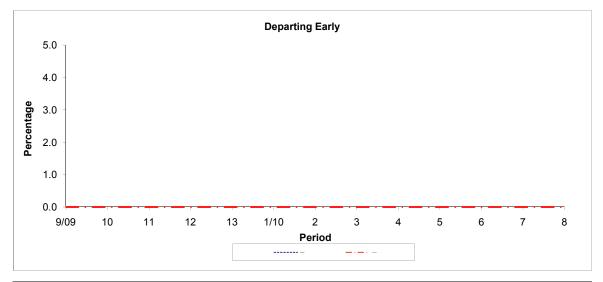
Period	9/09	10	11	12	13	1/10	2	3	4	5	6	7	8
2009/2010	7.70	6.90	5.50	4.90	5.20	4.40	4.10	3.20	4.10	3.40	3.00	3.20	4.20
Benchmark	3.20	3.20	3.20	3.20	3.20	3.20	3.20	3.20	3.20	3.20	3.20	3.20	3.20

Note: Reliability is based on 12 weeks rolling data

PART B - PERFORMANCE STATISTICS Route N134



Period	9/09	10	11	12	13	1/10	2	3	4	5	6	7	8
2009/2010	94.90	95.10	94.50	95.40	95.60	96.90	97.70	97.20	96.40	93.10	93.50	92.70	94.80
Min Standard	85.00	85.00	85.00	85.00	85.00	85.00	85.00	85.00	85.00	85.00	85.00	85.00	85.00



Period	9/09	10	11	12	13	1/10	2	3	4	5	6	7	8
2009/2010													
Benchmark	0.00	0.00	0.00	0.00	0.00	0.00	0.00	0.00	0.00	0.00	0.00	0.00	0.00

Note: Reliability is based on 12 weeks rolling data

LONDON BUSES - ROUTE DESCRIPTION

ROUTE 134: North Finchley - Tottenham Court Road Station (24 hour service)

Date of Structural Change: 4 February 2012.

Date of Service Change: 4 February 2012.

Reason for Issue: New Tender.

STREETS TRAVERSED

Towards Tottenham Court Road Station: North Finchley High Road, Woodhouse Road, Colney Hatch Lane, Muswell Hill Broadway, Muswell Hill Road, Archway Road, Junction Road, Fortess Road, Kentish Town Road, Camden Street, Camden Road, Bayham Street, Crowndale Road, Hampstead Road, Harrington Square, Hampstead Road, Euston Road, Gower Street, Bedford Square, Bloomsbury Street, Shaftesbury Avenue, High Holborn, St Giles High Street.

<u>Towards North Finchley:</u> Tottenham Court Road, Hampstead Road, Camden High Street, Kentish Town Road, Fortess Road, Junction Road, Highgate Hill, Tollhouse Way, Archway Road, Muswell Hill Road, Muswell Hill Broadway, Colney Hatch Lane, Woodhouse Road, Kingsway, Ballards Lane.

STANDING AND TURNING POINTS

NORTH FINCHLEY HIGH ROAD

Public offside stand for 4 buses on west side of High Road outside Tally Ho Public House commencing 20.7 metres south of lamp standard No. 151 and extending 44 metres north. Buses proceed from Ballards Lane via North Finchley High Road to stand, departing to North Finchley High Road. Set down in Ballards Lane, Stop Z2 and pick up in North Finchley High Road, Stop E.

AVAILABILITY: At any time.

OPERATING RESTRICTIONS: No more than 3 buses on Route 134 should be

scheduled to stand at any one time.

MEAL RELIEFS: No meal relief vehicles to stand at any time. FERRY VEHICLES: No ferry vehicles to park on stand at any time.

DISPLAY: North Finchley.

OTHER INFORMATION: Toilet facilities available 24hrs.

FRIERN BARNET, WOODHOUSE ROAD (from TOTTENHAM COURT ROAD STATION)

Public stand for 2 buses on south side of Woodhouse Road, commencing at rear of bus stop 9945 and extending 24 metres east.

Buses proceed from Woodhouse Road direct to stand, departing via Woodhouse Road and Circumnavigate Roundabout At Junction With Summers Lane to Woodhouse Road. Set down in Woodhouse Road, at Stop FL and pick up in Woodhouse Road, at Stop FW.

AVAILABILITY: At any time.

OPERATING RESTRICTIONS: Unscheduled curtailments only.

MEAL RELIEFS: No meal relief vehicles to stand at any time. FERRY VEHICLES: No ferry vehicles to park on stand at any time.

DISPLAY: Friern Barnet.

MUSWELL HILL BROADWAY

From North Finchley.

Buses proceed from Muswell Hill Broadway departing to Muswell Hill Broadway. Set down in Muswell Hill Broadway, at Stop B and pick up in Muswell Hill Broadway, at Stop A.

From Tottenham Court Road Station.

Buses proceed from Muswell Hill Broadway departing to Muswell Hill Broadway. Set down in Muswell Hill Broadway, at Stop F and pick up in Muswell Hill Broadway, at Stop E.

AVAILABILITY: At any time.

OPERATING RESTRICTIONS: Turning Point Only - Buses must not stand

DISPLAY: Muswell Hill.

ARCHWAY STATION, MACDONALD ROAD

Private stand for up to 16 buses in Bus Parking Area between east side of MacDonald Road and north side of Vorley Road.

From North Finchley.

Buses proceed from St John's Way via Highgate Hill, Macdonald Road and Bus Parking Area to stand, departing via Bus Parking Area and Vorley Road to Junction Road. Set down in Macdonald Road, at Alighting Point and pick up in Junction Road, at Stop V.

From Tottenham Court Road Station.

Buses proceed from Junction Road via Highgate Hill, Macdonald Road and Bus Parking Area to stand, departing via Bus Parking Area, Vorley Road, Junction Road, Highgate Hill, Tollhouse Way, Archway Road and St John's Way to Junction Road. Set down in Junction Road, at Stop V and pick up in Junction Road, at Stop W.

AVAILABILITY: At any time.

OPERATING RESTRICTIONS: Unscheduled curtailments only.

MEAL RELIEFS: No meal relief vehicles to stand at any time. FERRY VEHICLES: No ferry vehicles to park on stand at any time.

DISPLAY: Archway.

KENTISH TOWN STATION (from TOTTENHAM COURT ROAD STATION)

Buses proceed from Kentish Town Road via Highgate Road, Fortess Walk and Fortess Road departing to Kentish Town Road. Set down in Kentish Town Road, at Stop KF and pick up in Kentish Town Road, at Stop KE.

AVAILABILITY: At any time.

OPERATING RESTRICTIONS: Turning Point Only - Buses must not stand

DISPLAY: Kentish Town.

CAMDEN TOWN, CAMDEN GARDENS (from TOTTENHAM COURT ROAD STATION)

Public stand for three buses on north side of Camden Gardens, commencing 3 metres west of Camden Street and extending 31 metres west to a point 3 metres east of Kentish Town Road.

Buses proceed from Kentish Town Road via Camden Gardens to stand, departing via Camden Gardens and Camden Street to Camden Road. Set down in Kentish Town Road, at Stop L and pick up in Camden Road, at Stop S.

AVAILABILITY: At any time.

OPERATING RESTRICTIONS: Unscheduled curtailments only.

MEAL RELIEFS: No meal relief vehicles to stand at any time. FERRY VEHICLES: No ferry vehicles to park on stand at any time.

DISPLAY: Camden Town.

CAMDEN TOWN, BAYHAM STREET (from North Finchley)

Public stand on east side of Bayham Street, commencing opposite the party wall of "The Laurel Tree"/AFCO 95-111 and extending 26 metres south.

. D

Buses proceed from Camden Road via Bayham Street to stand, departing via Bayham Street and Pratt Street to Camden High Street. Set down in Camden Road, at Stop S and pick up in Camden High Street, at Stop Y.

AVAILABILITY: At any time.

OPERATING RESTRICTIONS: Unscheduled curtailments only.

MEAL RELIEFS: No meal relief vehicles to stand at any time. FERRY VEHICLES: No ferry vehicles to park on stand at any time.

DISPLAY: Camden Town.

MORNINGTON CRESCENT STATION (from North Finchley)

Public stand for two buses on east side (offside) of Hampstead Road, commencing 49 metres south of Harrington Square (north arm) and extending 26 metres south. Buses proceed from Harrington Square (East And South Sides) via Hampstead Road to stand, departing to Hampstead Road. Set down in Harrington Square, at Stop C and pick up in Hampstead Road, at Stop A.

AVAILABILITY: At any time.

OPERATING RESTRICTIONS: Unscheduled curtailments only.

MEAL RELIEFS: No meal relief vehicles to stand at any time. FERRY VEHICLES: No ferry vehicles to park on stand at any time.

DISPLAY: Mornington Crescent.

WARREN STREET STATION, UNIVERSITY COLLEGE HOSPITAL (from North Finchley)

Public stand for four buses on nearside of slip road on south side of Euston Road between Tottenham Court Road and Gower Street, commencing 5 metres west of a point opposite lamp standard no. 301 extending 40 metres west.

Buses proceed from Hampstead Road via Euston Road to stand, departing via Euston Road, Gower Street and Grafton Way to Tottenham Court Road. Set down in Hampstead Road, at Stop R and pick up in Tottenham Court Road, at Stop X.

AVAILABILITY: At any time.

OPERATING RESTRICTIONS: Unscheduled curtailments only

MEAL RELIEFS: No meal relief vehicles to stand at any time. FERRY VEHICLES: No ferry vehicles to park on stand at any time.

DISPLAY: Warren Street.

TOTTENHAM COURT ROAD STN, ST GILES HIGH STREET

Public stand for four buses on east side (offside) of St. Giles High Street, commencing at a point 15 metres south of the junction with New Oxford Street under Centrepoint Building and extending 46 metres south.

Buses proceed from St Giles High Street direct to stand, departing via St Giles High Street and New Oxford Street to Tottenham Court Road. Set down in St Giles High Street, at Stop T and pick up in Tottenham Court Road, at Stop C.

AVAILABILITY: At any time.

OPERATING RESTRICTIONS: No more than 2 buses on Route 134 should be

scheduled to stand at any one time.

MEAL RELIEFS: No meal relief vehicles to stand at any time. FERRY VEHICLES: No ferry vehicles to park on stand at any time.

DISPLAY: Tottenham Court Road.

Transport for London - Live Mileage List

Route 134 Service change 22386

Date 16 November 2009

limalina Dalas		OUT DIRECTION		
Timing Point Code	Stop Number	Stop Name	Metres	Miles
NTFYHR S	NTFYHR S	NORTH FINCHLEY, HIGH ROAD		
NTFYHR	28900	North Finchley Bus Station	0	0.00
	9934	North Finchley High Road	153	0.10
	9936	Grove Road	331	0.21
	9938	Woodhouse College	242	0.15
	9940	Lewes Road	211	0.13
FBARTH	9944	Colney Hatch Lane	324	0.20
	19610	Friern Barnet Road	217	0.13
	20146	Hillside Avenue	196	0.12
CHLNTS	19541	North Circular Road	485	0.30
	7520	Cromwell Road	315	0.20
	19607	Pembroke Road / St Peters Church	314	0.20
	1307	Wilton Road	311	0.19
	BP083	Alexandra Park Road	458	0.28
	1145	Muswell Hill	541	0.34
MHILBYS	1148	Queens Avenue	194	0.12
	19605	Fortis Green Road	297	0.18
	9443	Cranley Gardens	199	0.12
	BP2597	Cranley Gardens	168	0.10
	19604	Onslow Gardens	249	0.15
	BP3116	Highgate Wood	263	0.16
	1143	Wood Lane / Highgate Station	311	0.19
HIGHSN	9431	Highgate Station	203	0.13
	10860	Southwood Avenue	282	0.18
	1909	Northwood Road	277	0.17
	9863	Langdon Park Road	234	0.15
	9861	Waterlow Road	370	0.23
	67	Whittington Hospital	186	0.12
ARCHJR	33985	Archway Station	344	0.21
JNRDPG	11419	Pemberton Gardens	329	0.20
	11417	Monnery Road	267	0.17
	4717	Tufnell Park Station	255	0.16
	11413	Lady Somerset Road	332	0.21
	11409	Fortess Walk	262	0.16
KENTSN	1078	Kentish Town Station	263	0.16
	11392	Kentish Town Post Office	223	0.14
	669	Kentish Town Road/St. Andrew's Church	260	0.16
	2675	Royal College Street	193	0.12
	33096	Camden Gardens	272	0.17
CDTNSN	324	Camden Town Station	308	0.19
	33260	Pratt Street	353	0.22
MNCRSN	33291	Mornington Crescent Station	547	0.34
	1277	Silverdale	365	0.23
	1275	Robert Street	217	0.13
WARRST	33549	Warren Street Station / Euston Road	346	0.21
	29674	University College Hospital	459	0.29
	BP2167	Torrington Place	125	0.08
	29676	Chenies Street	229	0.14
	29735	Great Russell Street	379	0.24
	BP1722	New Oxford Street	233	0.14
TCTRSG	BP5282	Tottenham Court Road Station	309	0.19
TCTRSG S	TCTRSG S	ottenham Court Road Stn, St Giles High Stre	0	0.00

TOTAL ROUTE MILEAGE - OUT DIRECTION	14201	8.82
TOTAL NOOTE WILLIAMS - OUT DINECTION	metres	miles

		BACK DIRECTION		
Timing Point	Cton Number	Stan Nama	Motros	Miles
Code	Stop Number	Stop Name	Metres	Miles
TCTRSG S	TCTRSG S	ottenham Court Road Stn, St Giles High Street	•	0.00
TCTRTC	166	Tottenham Court Road Station	0	0.00
	BP2028	Percy Street	215	0.13
	660	Goodge Street Station	288	0.18
WARRST	8348	Warren Street Station	375	0.23
	25069	Drummond Street	232	0.14
	1276	Robert Street	146	0.09
	1278	Silverdale	383	0.24
MNCRSN	14639	Mornington Crescent Station	367	0.23
	BP765	Camden High Street	255	0.16
	34182	Camden Town / Parkway	234	0.15
CDTNSN	20407	Camden Town Station	231	0.14
	2674	Hawley Road	244	0.15
	668	Prince Of Wales Road	443	0.28
	11391	Kentish Town Post Office	306	0.19
KENTSN	1077	Kentish Town Station	301	0.19
	11408	Fortess Walk	236	0.15
	11412	Lady Somerset Road	187	0.12
	79	Tufnell Park Station	150	0.09
	BP1345	Junction Road	194	0.12
	11416	Monnery Road	203	0.13
JNRDPG	11420	Pemberton Gardens	272	0.17
	12619	Archway Station / Junction Road	338	0.21
ARCHHH	36803	Archway Station / Highgate Hill	115	0.07
	33982	Archway Road / Tollhouse Road	195	0.12
	9862	Waterlow Road	190	0.12
	9864	Langdon Park Road	441	0.27
	1908	Northwood Road	276	0.17
HIGHSN	9432	Highgate Station	389	0.24
	1142	Wood Lane / Highgate Station	270	0.17
	BP3230	Highgate Wood	335	0.21
	19603	Onslow Gardens	302	0.19
	9444	Cranley Gardens	256	0.16
	15599	Fortis Green Road	326	0.20
MHILBYS	1147	Muswell Hill	267	0.17
	1146	Queens Avenue	136	0.08
	80010	Meadow Drive	278	0.17
	1910	Alexandra Park Road	255	0.16
	1306	Wilton Road	362	0.22
	19606	Pembroke Road / St Peter's Church	347	0.22
	7521	Hampden Road	211	0.13
CHLNTS	19608	North Circular Road	468	0.29
	29919	Firs Avenue	180	0.11
	20145	Hillside Avenue	377	0.23
	19609	Friern Barnet Road	181	0.11
FBARTH	9945	Colney Hatch Lane	108	0.07
	9941	Summers Lane	281	0.17
	9939	Crescent Way	193	0.12
	9937	Woodhouse College	176	0.11
	9935	North Finchley	342	0.21
	9933	North Finchley High Road	173	0.11
NTFYHR	BP3223	Tally Ho Corner	336	0.21
NTFYHR S	NTFYHR S	NORTH FINCHLEY, HIGH ROAD	0	0.00
			-	2.00
			12266	0 21

TOTAL ROUTE MILEAGE - BACK DIRECTION	13366	8.31
TOTAL ROOTE WILLIAGE BACK BIRLETION	metres	miles