7. Service Specification

Route: 160 & 660 Contract Reference: QC74802

This Service Specification forms section 7 of the ITT and should be read in conjunction with the ITT document, Version 1 dated 29 September 2011.

You are formally invited to tender for the provision of the bus service detailed below and in accordance with this Service Specification. Tenderers must ensure that a Compliant Tender is submitted and this will only be considered for evaluation if all parts of the Tender documents, as set out in section 11, have been received by the Corporation by the Date of Tender. The Tender must be fully completed in the required format, in accordance with the Instructions to Tenderers. A Compliant Tender must comply fully with the requirements of the Framework Agreement; adhere to the requirements of the Service Specification; and reflect the price of operating the Services with new vehicles.

| Terminus Points – Route No. 160 | Catford and Sidcup Station, Jubilee Way |
|---------------------------------|--|
| Terminus Points – Route No. 660 | Bromley Road, Daneby Road to Bexley Road, Riefield Road |
| Contract Basis | Incentivised |
| Commencement Date | 18 th September 2021 |
| Vehicle Type | 87 capacity, dual door, double deck |
| Current Maximum Approved | 10.2 metres long and 2.55 metres wide |
| Dimensions | |
| New Vehicles Mandatory | Yes |
| Hybrid Price Required | Yes |
| Electric Price Required | Yes - Please note |
| (for double deck vehicles) | |
| Sponsored Route | No |
| Advertising Rights | Operator |
| Minimum Performance Standard | Departing on Time - No less than 78.00% |
| - Route No. 160 | |
| Extension Threshold | Departing on Time Threshold - 81.00% |
| - Route No. 160 | |
| Minimum Operated Mileage | No less than 98.00% |
| Standard – Route No. 160 | |
| Departing on Time | No less than 100.00% |
| - Route No. 660 | |
| Departing Early – Route No. 660 | No more than 0.00% |
| Deductible Lost Mileage | No more than 0.00% |
| - Route No. 660 | |
| Non Deductible Lost Mileage | No more than 0.00% |
| - Route No. 660 | |

The Date of Tender for this ITT is: No later than 12 Noon on Tuesday 8th September 2020 Tenderers should refer to section 3 of Part A for the Service Specification Explanatory Notes and Appendix B of section 5 for the Example Service Specification of the ITT document.

SERVICE SPECIFICATION

- 1) SERVICE SPEC ROUTE SPECIFICATION INFORMATION
- 2) NOTES
- 3) SCHEDULE REQUIREMENTS & PINCHPOINTS
- 4) OPERATIONAL CONSIDERATIONS
- 5) ROUTE RECORD, CURRENT PERFORMANCE, QSI BY TIME OF DAY, IBUS MILEAGE & QSI POINTS

2) NOTES

Proposed Changes:

At this time, no changes are proposed to the existing service for introduction prior to the commencement of the new Route Agreement for Route No. 160 & 660.

Tenderers should note that there are no changes proposed as part of this Service Specification for Route No. 160 & 660

Tenderers should refer to Route No. 660 schedules dated 03/09/2018 rather than the current emergency schedules.

 Tenderers should note that Route Nos. 160 & 660 are contracted as a single route and thus bids must be submitted on this basis.

Operators should provide the following prices:

- 1. Annual diesel-electric hybrid price based on minimum 5 year contract.
- 2. Annual electric price based on a minimum 5 year contract. Tenderers should outline the strategy they would adopt for recharging these vehicles, together with any other operational and infrastructure assumptions, within the tender submission.

Tenderers are encouraged to offer alternative vehicle options in accordance with Part 9 of their tender, including but not limited to:

- 1. Alternative Zero Emission vehicles (e.g. hydrogen).
- 2. Vehicles that offer genuine increased capacity and are certified as such.
- 3. Existing vehicles. Costs must include upgrading to EURO VI Emissions Standards where required. Please note that existing diesel vehicles will NOT be considered for routes which are already operated by hybrids. For routes already operated by Zero Emission vehicles, no other type will be considered.

If submitting bids based on electric vehicles, Tenderers are reminded of the revised charging equipment specification requirements applicable from Tranche 726.

The welfare of bus drivers during their working day is essential, and appropriate locations for sign-on and sign-off as well as meal reliefs should be identified within the bid. These locations should have appropriate facilities available for drivers at the beginning and end of shifts to carry out their duties (including fitness for duty). For breaks and periods of rest between work there should be appropriate toilet provision (including the availability, condition and cleanliness of the facilities) and suitable locations to take a break. Whilst the obligation to provide suitable facilities remains with the bus operator, if there are any risks in not being able to supply these, the bus operator must make TfL aware in their tender or at any later stage when this becomes apparent.

3) SCHEDULE REQUIREMENTS & PINCHPOINTS

3.1) MONDAY TO FRIDAY SCHEDULE REQUIREMENTS & PINCHPOINTS

ROUTE NO. 160

| Catford, Thom | as Lane to Sido | cup Station, | Sidcup Station, | Jubilee Way to | o Catford | | | |
|--------------------|-----------------|--------------|--------------------------------------|-----------------------|------------|--|--|--|
| Jubilee Way | | | Bridge Station | _ | | | | |
| First departure | no later than 0 | 530. | First departure no later than 0520. | | | | | |
| 0525 - 0630 | Every 20 minu | utes | 0515 - 0600 | Every 20 mini | utes | | | |
| 0631 - 1930 | Every 15 minu | utes | 0601 - 1930 | Every 15 minutes | | | | |
| 1931 - 2130 | Every 20 minu | utes | 1931 - 2130 | Every 20 minutes | | | | |
| 2131 - 0020 | Every 30 minu | utes | 2131 - 0020 | 0020 Every 30 minutes | | | | |
| Last departure | no earlier than | 0015. | Last departure no earlier than 0015. | | | | | |
| Pinchpoints | | | | | | | | |
| Chislehurst, | 0705 - 0905 | 15 minutes | Eltham High | 0700 - 0900 | 15 minutes | | | |
| War | 1500 - 1640 | 15 minutes | Street, Boots | 1455 - 1625 | 15 minutes | | | |
| Memorial | | | | | | | | |

3.1) MONDAY TO FRIDAY (EXCEPT WEDNESDAYS) SCHOOLDAYS SCHEDULE REQUIREMENTS

ROUTE NO. 660

| Bromley Road, D | aneby Road to Bexley | Bexley Road, Riefield Road to Bromley | | | | | |
|-------------------|----------------------|---------------------------------------|-------------|--|--|--|--|
| Road, Riefield Ro | ad | Road, Daneby Road | | | | | |
| 0739 | One journey | 1540 | One journey | | | | |

3.2) WEDNESDAYS SCHOOLDAYS SCHEDULE REQUIREMENTS

ROUTE NO. 660

| Bromley Road | d, Daneby Road to Bexley | Bexley Road, Riefield Road to Bromley | | | | | | |
|----------------|--------------------------|---------------------------------------|-------------|--|--|--|--|--|
| Road, Riefield | d Road | Road, Daneby Road | | | | | | |
| 0739 | One journey | 1420 | One journey | | | | | |

The timetable for Route No. 660 is specifically designed to meet the start and finish times of Stationers' Crown Woods Academy in the Bexley area.

3.2) SATURDAY AND GOOD FRIDAY SCHEDULE REQUIREMENTS & PINCHPOINTS

ROUTE NO. 160

| Catford, Thom | as Lane to Sido | cup Station, | Sidcup Station, | Jubilee Way to | o Catford | | | |
|-----------------|-----------------|--------------|--------------------------------------|-----------------------|-----------|--|--|--|
| Jubilee Way | | | Bridge Station | | | | | |
| First departure | no later than 0 |)530. | First departure no later than 0520. | | | | | |
| 0525 - 0730 | Every 30 mini | utes | 0515 - 0745 | Every 30 minu | utes | | | |
| 0731 - 0810 | Every 20 mini | utes | 0746 - 0825 | Every 20 mini | utes | | | |
| 0811 - 1855 | Every 15 minu | utes | 0826 - 1855 | Every 15 minutes | | | | |
| 1856 - 2015 | Every 20 mini | utes | 1856 - 2015 | Every 20 minutes | | | | |
| 2016 - 0020 | Every 30 minu | utes | 2016 - 0020 | Every 30 minutes | | | | |
| Last departure | no earlier than | 0015. | Last departure no earlier than 0015. | | | | | |
| Pinchpoints | | | | | | | | |
| Chislehurst, | 0845 - 1100 | 15 minutes | Eltham High | 0850 - 1105 15 minu | | | | |
| War | | | Street, Boots | | | | | |
| Memorial | | | | | | | | |

3.3) SUNDAY AND PUBLIC HOLIDAYS (EXCEPT GOOD FRIDAY AND CHRISTMAS DAY) SCHEDULE REQUIREMENTS & PINCHPOINTS

ROUTE NO. 160

| 110012 110. 10 | , | | | | | | | |
|-----------------|-----------------|--------------|--------------------------------------|------------------|------------|--|--|--|
| Catford, Thom | as Lane to Sido | cup Station, | Sidcup Station, | Jubilee Way to | o Catford | | | |
| Jubilee Way | | | Bridge Station | | | | | |
| First departure | no later than 0 | 645. | First departure | no later than 0 | 645. | | | |
| 0640 - 0940 | Every 30 mini | utes | 0640 - 0940 | Every 30 min | utes | | | |
| 0941 - 1820 | Every 20 mini | utes | 0941 - 1920 | Every 20 minutes | | | | |
| 1821 - 0020 | Every 30 mini | utes | 1921 - 0020 | Every 30 minutes | | | | |
| Last departure | no earlier than | 0015. | Last departure no earlier than 0015. | | | | | |
| Pinchpoints | | | | | | | | |
| Chislehurst, | 1025 - 1125 | 20 minutes | Eltham High | 1015 - 1115 | 20 minutes | | | |
| War | | | Street, Boots | | | | | |
| Memorial | | | | | | | | |

Tenderers must identify the cost of the Boxing Day element of this service separately.

4) OPERATIONAL CONSIDERATIONS

None applicable.

5) ROUTE RECORD, CURRENT PERFORMANCE, QSI BY TIME OF DAY, IBUS MILEAGE & QSI POINTS

- 5.1) ROUTE RECORD As per Busnet printout.
- 5.2) CURRENT PERFORMANCE As per current print out.
- 5.3) QSI BY TIME OF DAY As per current print out.
- 5.4) IBUS MILEAGE & QSI POINTS As per current print out.

LONDON BUSES - ROUTE DESCRIPTION

ROUTE 160: Catford, Thomas Lane - Sidcup Station

Date of Structural Change: 18 September 2021. **Date of Service Change:** 18 September 2021.

Reason for Issue: New Tender.

STREETS TRAVERSED

Towards Sidcup Station: Thomas Lane, Catford Road, Rushey Green, Brownhill Road, Plassy Road, Sangley Road, Sandhurst Road, Verdant Lane, St Mildreds Road, Westhorne Avenue, Yorkshire Grey Roundabout, Middle Park Avenue, Kingsground, Eltham Hill, Eltham High Street, Southend Crescent, Footscray Road, Southwood Road, Green Lane, Edgebury, Belmont Lane, Green Lane, Heathfield Lane, Loop Road, Centre Common Road, Bromley Lane, Perry Street, Frognal Corner, Chislehurst Road, Elm Road, Station Road, Hatherley Crescent, Faraday Avenue, Jubilee Way, Bus Turning Circle, Jubilee Way.

Towards Catford, Thomas Lane: Jubilee Way, Faraday Avenue, Hatherley Crescent, Station Road, Elm Road, Chislehurst Road, Frognal Corner, Perry Street, Bromley Lane, Centre Common Road, Chislehurst High Street, Albany Road, Green Lane, Belmont Lane, Edgebury, Green Lane, Southwood Road, Footscray Road, Southend Crescent, Eltham High Street, Eltham Hill, Kingsground, Middle Park Avenue, Yorkshire Grey Roundabout, Westhorne Avenue, St Mildreds Road, Verdant Lane, Sandhurst Road, Sangley Road, Rushey Green, Catford Road, Doggett Road.

AUTHORISED STANDS, CURTAILMENT POINTS, & BLIND DESCRIPTIONS

Please note that only stands, curtailment points, & blind descriptions as detailed in this contractual document may be used.

CATFORD, THOMAS LANE

Public stand for three buses on east side of Thomas Lane, commencing 25 metres south of the south kerbline of Holbeach Road and extending 25 metres south.

Buses proceed from Thomas Lane via Holbeach Road and Doggett Road to stand, departing to Thomas Lane. Set down in Doggett Road, at Stop AA (40089 - Catford Bridge Station # and pick up in Thomas Lane, at Stop Q (40090 - Thomas Lane, First Stop on LOR: 40090 - Thomas Lane).

AVAILABILITY: At any time.

OPERATING RESTRICTIONS: No more than 2 buses on Route 160 should be

scheduled to stand at any one time.

MEAL RELIEFS: No meal relief vehicles to stand at any time. FERRY VEHICLES: No ferry vehicles to park on stand at any time.

BLIND DISPLAY: Catford Bridge.

HITHER GREEN, SANDHURST ROAD (from SIDCUP STATION)

Buses proceed from Sandhurst Road via Torridon Road and Brownhill Road departing to St Mildreds Road. Set down in Sandhurst Road, at Stop V (43008 - Minard Road, Last Stop on LOR: 43008 - Minard Road) and pick up in St Mildreds Road, at Stop J (17483 - Parkcroft Road, First Stop on LOR: 17483 - Parkcroft Road).

AVAILABILITY: At any time.

OPERATING RESTRICTIONS: Turning Point Only - Buses must not stand

BLIND DISPLAY: Hither Green.

ELTHAM GREEN, MIDDLE PARK AVENUE (from SIDCUP STATION)

Buses proceed from Middle Park Avenue via Yorkshire Grey Roundabout departing to Middle Park Avenue. Set down in Middle Park Avenue, at stop WK (12225 - Middle Park Avenue / Westhorne Avenue, Last Stop on LOR: 12225 - Middle Park Avenue / Westhorne Avenue) and pick up in Middle Park Avenue, at stop EO (12226 - Eltham Green School, First Stop on LOR: 12226 - Eltham Green School).

AVAILABILITY: At any time.

OPERATING RESTRICTIONS: Turning Point Only - Buses must not stand

BLIND DISPLAY: Eltham, Yorkshire Grey.

ELTHAM, HIGH STREET

Public stand for 3 buses on north side of Eltham High Street opposite Marlowe Gardens commencing 4 metres west of lamp standard No. 89 and extending 36 metres west.

From Catford, Thomas Lane.

Buses proceed from Eltham High Street direct to stand, departing via Eltham High Street, Southend Crescent and Footscray Road to Eltham High Street. Set down in Eltham High Street, at Stop Q (12924 - Eltham High Street / Pound Place, Last Stop on LOR: 12924 - Eltham High Street / Pound Place) and pick up in Eltham High Street, at Stop P (20548 - Eltham High Street / St Mary's Place, First Stop on LOR: 20548 - Eltham High Street / St Mary's Place).

From Sidcup Station.

Buses proceed from Footscray Road via Eltham High Street to stand, departing via Eltham High Street to Southend Crescent. Set down in Footscray Road, at Stop FGat Stop FG (3379 - Footscray Road / Southend Crescent, Last Stop on LOR: 3379 - Footscray Road / Southend Crescent) and pick up in Southend Crescent, at Stop B (34443 - Southend Crescent / Wythens Walk, First Stop on LOR: 34443 - Southend Crescent / Wythens Walk).

AVAILABILITY: At any time.

OPERATING RESTRICTIONS: Unscheduled curtailments only.

MEAL RELIEFS: No meal relief vehicles to stand at any time. FERRY VEHICLES: No ferry vehicles to park on stand at any time.

BLIND DISPLAY: Eltham, High Street.

NEW ELTHAM STATION

Buses proceed out of service from Footscray Road. Set down in Footscray Road, at Stop J (1680 - New Eltham Station # / Footscray Road, Last Stop on LOR: 1680 - New Eltham Station # / Footscray Road).

AVAILABILITY: At any time.

OPERATING RESTRICTIONS: Unscheduled curtailments only

BLIND DISPLAY: New Eltham Station.

CHISLEHURST, GORDON ARMS (from SIDCUP STATION)

Public stand for up to 3 buses on east side of Green Lane commencing 3 metres south of lamp standard No. G3617 and extending 31 metres north.

Buses proceed from Albany Road via Green Lane to stand, departing via Green Lane and Heathfield Lane to Loop Road. Set down in Albany Road, at Stop B (19918 - Albany Road / Green Lane, Last Stop on LOR: 19918 - Albany Road / Green Lane) and pick up in Loop Road, at Stop M (27780 - Loop Road, First Stop on LOR: 27780 - Loop Road).

AVAILABILITY: At any time.

OPERATING RESTRICTIONS: Unscheduled curtailments only

MEAL RELIEFS: No meal relief vehicles to stand at any time. FERRY VEHICLES: No ferry vehicles to park on stand at any time.

BLIND DISPLAY: Chislehurst.

CHISLEHURST, WAR MEMORIAL (from Catford, Thomas Lane)

Private stand for 2 buses on south side of Pound Way between the two arms of Royal Parade.

Buses proceed from Centre Common Road via Bromley Lane and Pound Way to stand, departing via Pound Way and Royal Parade to Centre Common Road. Set down in Centre Common Road, at Stop P (17523 - Centre Common Road / War Memorial, Last Stop on LOR: 17523 - Centre Common Road / War Memorial) and pick up in Centre Common Road, at Stop N (17522 - Centre Common Road / War Memorial, First Stop on LOR: 17522 - Centre Common Road / War Memorial).

AVAILABILITY: At any time.

OPERATING RESTRICTIONS: Unscheduled curtailments only.

MEAL RELIEFS: No meal relief vehicles to stand at any time. FERRY VEHICLES: No ferry vehicles to park on stand at any time.

BLIND DISPLAY: Chislehurst, War Memorial.

SIDCUP QUEEN MARY'S HOSPITAL (from Catford, Thomas Lane)

Buses proceed from Chislehurst Road via Frognal Avenue departing to Chislehurst Road. Set down in Chislehurst Road, at Stop HJ (16648 - Queen Mary's Hospital, Last Stop on LOR: 16648 - Queen Mary's Hospital) and pick up in Chislehurst Road, at Stop HH (16649 - Queen Mary's Hospital).

AVAILABILITY: At any time.

OPERATING RESTRICTIONS: Turning Point Only - Buses must not stand

BLIND DISPLAY: Queen Mary's Hospital.

SIDCUP STATION, JUBILEE WAY

Public stand for two buses on north side of Jubilee Way, commencing 24 metres east of the station car park entrance and extending 22 metres west.

Buses proceed from Jubilee Way direct to stand, departing to Jubilee Way. Set down in Jubilee Way, at Stop D (36002 - Sidcup Station #, Last Stop on LOR: 36002 - Sidcup Station #) and pick up in Jubilee Way, at Stop F (BP2296 - Sidcup Station #, First Stop on LOR: BP2296 - Sidcup Station #).

AVAILABILITY: At any time.

OPERATING RESTRICTIONS: No more than 2 buses on Route 160 should be

scheduled to stand at any one time.

MEAL RELIEFS: No meal relief vehicles to stand at any time. FERRY VEHICLES: No ferry vehicles to park on stand at any time.

BLIND DISPLAY: Sidcup Station.

OTHER INFORMATION: South Eastern Trains toilet facilities available 0600-2000

daily.

LONDON BUSES - ROUTE DESCRIPTION

ROUTE 660: Catford Bus Garage - Avery Hill, Crown Woods School

Date of Structural Change: 18 September 2021.

Date of Service Change: 18 September 2021.

Reason for Issue: New Tender.

STREETS TRAVERSED

Towards Avery Hill, Crown Woods School: Bromley Road, Rushey Green, Brownhill Road, St Mildreds Road, Westhorne Avenue, Yorkshire Grey Roundabout, Middle Park Avenue, Kingsground, Eltham Hill, Eltham High Street, Bexley Road.

<u>Towards Catford Bus Garage:</u> Bexley Road, Avery Hill Road, Circumnavigate Roundabout At Junction With Halfway Street, Avery Hill Road, Bexley Road, Eltham High Street, Eltham Hill, Kingsground, Middle Park Avenue, Yorkshire Grey Roundabout, Westhorne Avenue, St Mildreds Road, Brownhill Road, Plassy Road, Sangley Road, Bromley Road.

AUTHORISED STANDS, CURTAILMENT POINTS, & BLIND DESCRIPTIONS

Please note that only stands, curtailment points, & blind descriptions as detailed in this contractual document may be used.

CATFORD BUS GARAGE

Buses proceed out of service from Bromley Road. Buses depart from out of service to Bromley Road. Set down in Bromley Road (BP4534 - Catford Garage, Last Stop on LOR: BP4534 - Catford Garage) and pick up in Bromley Road, at Stop BC (33056 - Newquay Road, First Stop on LOR: 33056 - Newquay Road).

AVAILABILITY: At any time.

OPERATING RESTRICTIONS: No more than 1 bus on Route 660 should be scheduled

to stand at any one time.

BLIND DISPLAY: Bellingham, Catford Bus Garage.

OTHER INFORMATION: No toilet facilities available.

AVERY HILL, BEXLEY ROAD

Buses proceed out of service from Bexley Road. Buses depart from out of service to Bexley Road. Set down in Bexley Road, at Stop AY (BP3597 - Bexley Road / Crown Woods School, Last Stop on LOR: BP3597 - Bexley Road / Crown Woods School) and pick up in Bexley Road, at Stop AY (BP3597 - Bexley Road / Crown Woods School, First Stop on LOR: BP3597 - Bexley Road / Crown Woods School).

AVAILABILITY: At any time.

OPERATING RESTRICTIONS: None.

BLIND DISPLAY: Crown Woods School.

OTHER INFORMATION: Turning point only - Buses must not wait longer than is

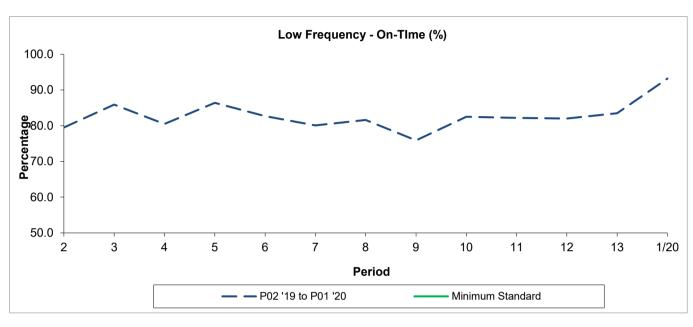
necessary to pick up and set down passengers at these

stops.

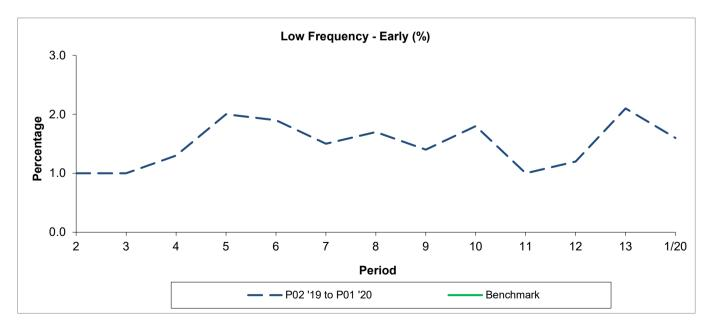


Route 160

Reliability Performance



| Period | 2 | 3 | 4 | 5 | 6 | 7 | 8 | 9 | 10 | 11 | 12 | 13 | 1/20 |
|--------------------|-------|-------|-------|-------|-------|-------|-------|-------|-------|-------|-------|-------|-------|
| P02 '19 to P01 '20 | 79.50 | 85.90 | 80.50 | 86.40 | 82.70 | 80.10 | 81.60 | 75.90 | 82.50 | 82.20 | 82.00 | 83.50 | 93.20 |
| Minimum Standard | | | | | | | | | | | | | |

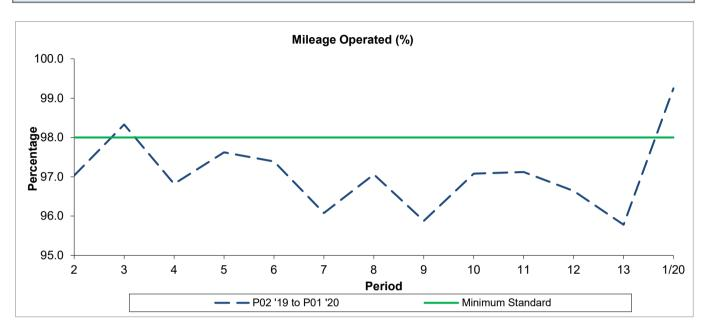


| Period | 2 | 3 | 4 | 5 | 6 | 7 | 8 | 9 | 10 | 11 | 12 | 13 | 1/20 |
|--------------------|------|------|------|------|------|------|------|------|------|------|------|------|------|
| P02 '19 to P01 '20 | 1.00 | 1.00 | 1.30 | 2.00 | 1.90 | 1.50 | 1.70 | 1.40 | 1.80 | 1.00 | 1.20 | 2.10 | 1.60 |
| Benchmark | | | | | | | | | | | | | |

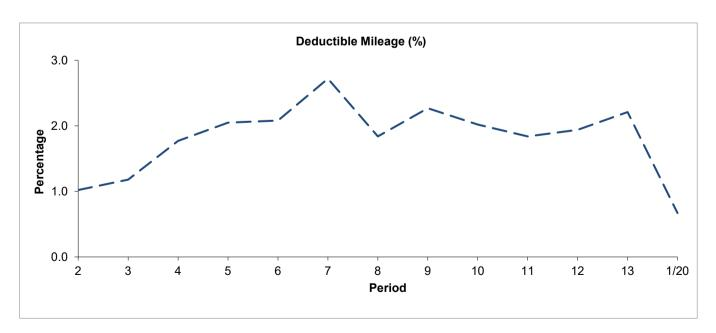


Route 160

Mileage Performance



| Period | 2 | 3 | 4 | 5 | 6 | 7 | 8 | 9 | 10 | 11 | 12 | 13 | 1/20 |
|--------------------|-------|-------|-------|-------|-------|-------|-------|-------|-------|-------|-------|-------|-------|
| P02 '19 to P01 '20 | 97.03 | 98.33 | 96.82 | 97.62 | 97.39 | 96.08 | 97.06 | 95.88 | 97.08 | 97.12 | 96.64 | 95.78 | 99.25 |
| Minimum Standard | 98.00 | 98.00 | 98.00 | 98.00 | 98.00 | 98.00 | 98.00 | 98.00 | 98.00 | 98.00 | 98.00 | 98.00 | 98.00 |

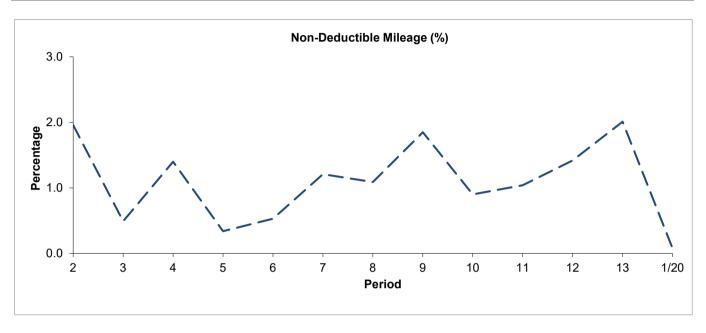


| Period | 2 | 3 | 4 | 5 | 6 | 7 | 8 | 9 | 10 | 11 | 12 | 13 | 1/20 |
|--------------------|------|------|------|------|------|------|------|------|------|------|------|------|------|
| P02 '19 to P01 '20 | 1.02 | 1.18 | 1.77 | 2.05 | 2.08 | 2.72 | 1.84 | 2.27 | 2.02 | 1.84 | 1.94 | 2.21 | 0.67 |



Route 160

Mileage Performance



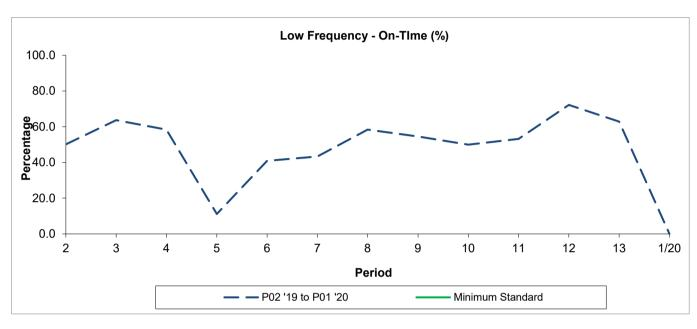
| Period | 2 | 3 | 4 | 5 | 6 | 7 | 8 | 9 | 10 | 11 | 12 | 13 | 1/20 |
|--------------------|------|------|------|------|------|------|------|------|------|------|------|------|------|
| P02 '19 to P01 '20 | 1.96 | 0.49 | 1.40 | 0.34 | 0.53 | 1.21 | 1.09 | 1.85 | 0.90 | 1.04 | 1.42 | 2.01 | 0.08 |

Mileage Performance figures are based on four weeks data

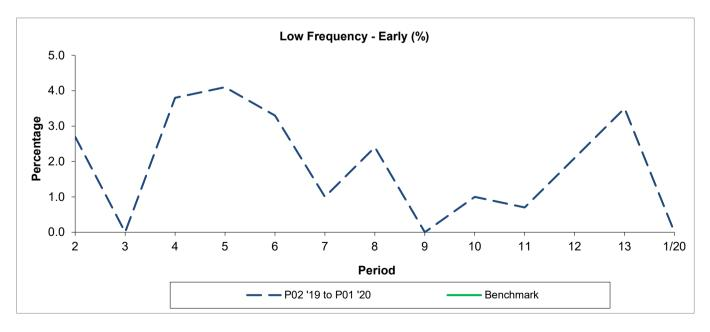


Route 660

Reliability Performance



| Period | 2 | 3 | 4 | 5 | 6 | 7 | 8 | 9 | 10 | 11 | 12 | 13 | 1/20 |
|--------------------|-------|-------|-------|-------|-------|-------|-------|-------|-------|-------|-------|-------|------|
| P02 '19 to P01 '20 | 50.10 | 63.70 | 58.40 | 11.20 | 40.90 | 43.30 | 58.40 | 54.50 | 50.00 | 53.20 | 72.20 | 62.90 | 0.00 |
| Minimum Standard | | | | | | | | | | | | | |

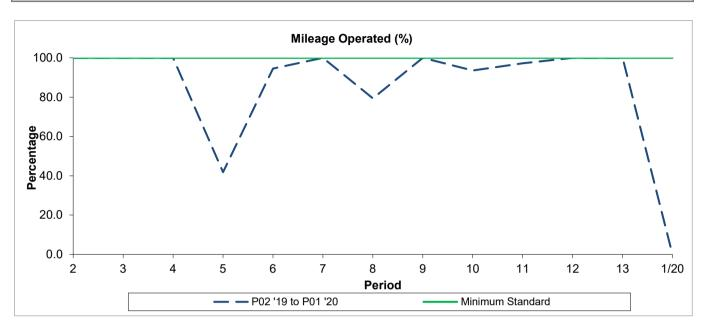


| Period | 2 | 3 | 4 | 5 | 6 | 7 | 8 | 9 | 10 | 11 | 12 | 13 | 1/20 |
|--------------------|------|------|------|------|------|------|------|------|------|------|------|------|------|
| P02 '19 to P01 '20 | 2.70 | 0.00 | 3.80 | 4.10 | 3.30 | 1.00 | 2.40 | 0.00 | 1.00 | 0.70 | 2.10 | 3.50 | 0.00 |
| Benchmark | | | | | | | | | | | | | |

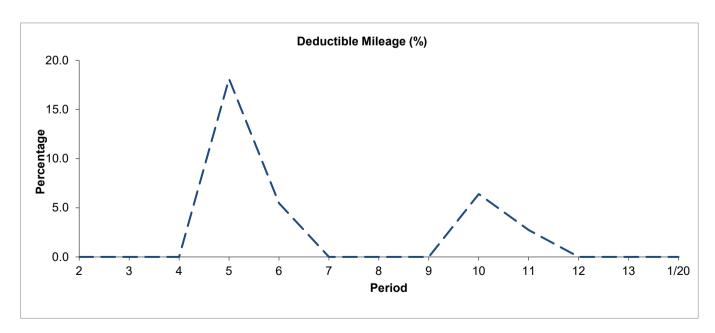


Route 660

Mileage Performance



| Period | 2 | 3 | 4 | 5 | 6 | 7 | 8 | 9 | 10 | 11 | 12 | 13 | 1/20 |
|--------------------|--------|--------|--------|--------|--------|--------|--------|--------|--------|--------|--------|--------|--------|
| P02 '19 to P01 '20 | 100.00 | 100.00 | 100.00 | 41.88 | 94.53 | 100.00 | 79.37 | 100.00 | 93.60 | 97.26 | 100.00 | 100.00 | 0.00 |
| Minimum Standard | 100.00 | 100.00 | 100.00 | 100.00 | 100.00 | 100.00 | 100.00 | 100.00 | 100.00 | 100.00 | 100.00 | 100.00 | 100.00 |

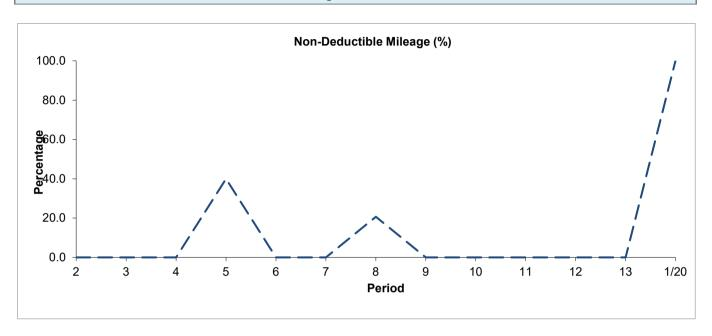


| Period | 2 | 3 | 4 | 5 | 6 | 7 | 8 | 9 | 10 | 11 | 12 | 13 | 1/20 |
|--------------------|------|------|------|-------|------|------|------|------|------|------|------|------|------|
| P02 '19 to P01 '20 | 0.00 | 0.00 | 0.00 | 18.12 | 5.47 | 0.00 | 0.00 | 0.00 | 6.40 | 2.74 | 0.00 | 0.00 | 0.00 |



Route 660

Mileage Performance



| Period | 2 | 3 | 4 | 5 | 6 | 7 | 8 | 9 | 10 | 11 | 12 | 13 | 1/20 |
|--------------------|------|------|------|-------|------|------|-------|------|------|------|------|------|--------|
| P02 '19 to P01 '20 | 0.00 | 0.00 | 0.00 | 40.00 | 0.00 | 0.00 | 20.63 | 0.00 | 0.00 | 0.00 | 0.00 | 0.00 | 100.00 |

Mileage Performance figures are based on four weeks data

ROUTE 160 - FULL IBUS RESULTS BY TIME OF DAY

QUARTERS 01/19 to 04/19 (01/04/2019 to 31/03/2020)

MONDAY - FRIDAY

| Time Range | Expected Buses | Observed Buses | Observed Buses (%) | Linked Buses (%) | On Time (%) | Non Arrival / Not Linked (%) | Early (%) | Late (%) |
|-----------------------|-------------------|-------------------|-----------------------|------------------|-------------|------------------------------------|-----------|----------|
| 05:00 - 07:00 | 23,199 | 22,398 | 96.5 | 97.3 | 90.6 | 2.7 | 0.4 | 6.2 |
| 07:00 - 10:00 | 54,103 | 52,118 | 96.3 | 94.7 | 77.4 | 5.4 | 1.5 | 15.7 |
| 10:00 - 13:00 | 53,741 | 52,062 | 96.9 | 95.9 | 83.1 | 4.1 | 1.1 | 11.7 |
| 13:00 - 16:00 | 54,866 | 52,553 | 95.8 | 94.9 | 80.3 | 5.3 | 1.7 | 12.7 |
| 16:00 - 19:00 | 54,290 | 51,907 | 95.6 | 92.4 | 74.6 | 7.8 | 2.1 | 15.5 |
| 19:00 - 22:00 | 45,999 | 44,697 | 97.2 | 96.6 | 87.9 | 3.6 | 1.3 | 7.1 |
| 22:00 - 24:00 | 18,300 | 18,170 | 99.3 | 98.2 | 91.9 | 1.8 | 0.8 | 5.4 |
| All Locations Summary | 304,498 | 293,905 | 96.5 | 95.2 | 80.5 | 5.3 | 1.5 | 12.7 |

SATURDAY

| Time Range | Expected Buses | Observed Buses | Observed Buses (%) | Linked Buses (%) | On Time (%) | Non Arrival / Not Linked (%) | Early (%) | Late (%) |
|-----------------------|-------------------|-------------------|-----------------------|------------------|-------------|------------------------------------|-----------|----------|
| 05:00 - 07:00 | 2,790 | 2,697 | 96.7 | 97.5 | 93.7 | 2.5 | 0.1 | 3.7 |
| 07:00 - 10:00 | 8,835 | 8,552 | 96.8 | 96.9 | 87.4 | 3.0 | 0.5 | 9.1 |
| 10:00 - 13:00 | 10,992 | 10,652 | 96.9 | 96.6 | 83.5 | 3.5 | 1.6 | 11.4 |
| 13:00 - 16:00 | 10,934 | 10,619 | 97.1 | 95.3 | 84.1 | 4.8 | 1.7 | 9.5 |
| 16:00 - 19:00 | 11,152 | 10,893 | 97.7 | 97.3 | 87.6 | 2.7 | 1.3 | 8.4 |
| 19:00 - 22:00 | 7,812 | 7,713 | 98.7 | 97.6 | 88.8 | 2.5 | 1.2 | 7.5 |
| 22:00 - 24:00 | 3,690 | 3,676 | 99.6 | 98.4 | 90.1 | 1.5 | 0.5 | 7.9 |
| All Locations Summary | 56,205 | 54,802 | 97.5 | 96.8 | 86.3 | 3.3 | 1.3 | 9.1 |

SUNDAY AND BANK HOLIDAYS

| Time Range | Expected Buses | Observed Buses | Observed Buses (%) | Linked Buses (%) | On Time (%) | Non Arrival / Not Linked (%) | Early (%) | Late (%) |
|-----------------------|-------------------|-------------------|-----------------------|------------------|-------------|------------------------------------|-----------|----------|
| 05:00 - 07:00 | 443 | 422 | 95.3 | 96.2 | 95.0 | 4.0 | 0.0 | 1.0 |
| 07:00 - 10:00 | 6,180 | 5,993 | 97.0 | 98.2 | 92.3 | 1.9 | 0.4 | 5.4 |
| 10:00 - 13:00 | 9,073 | 8,784 | 96.8 | 97.2 | 87.5 | 2.8 | 1.5 | 8.2 |
| 13:00 - 16:00 | 9,328 | 9,254 | 99.2 | 98.1 | 85.8 | 1.9 | 1.1 | 11.2 |
| 16:00 - 19:00 | 9,191 | 9,142 | 99.5 | 98.3 | 88.0 | 1.8 | 1.1 | 9.0 |
| 19:00 - 22:00 | 6,892 | 6,772 | 98.3 | 98.0 | 88.9 | 2.0 | 0.7 | 8.5 |
| 22:00 - 24:00 | 4,049 | 4,025 | 99.4 | 98.7 | 94.3 | 1.3 | 1.5 | 2.8 |
| All Locations Summary | 45,156 | 44,392 | 98.3 | 98.0 | 88.4 | 2.1 | 1.1 | 8.5 |

ALL DAYS

| Time Range | Expected Buses | Observed Buses | Observed Buses (%) | Linked Buses (%) | On Time (%) | Non Arrival / Not Linked (%) | Early (%) | Late (%) |
|-----------------------|-------------------|-------------------|-----------------------|------------------|-------------|------------------------------------|-----------|----------|
| 05:00 - 07:00 | 26,432 | 25,517 | 96.5 | 97.3 | 91.1 | 2.8 | 0.4 | 5.7 |
| 07:00 - 10:00 | 69,118 | 66,663 | 96.4 | 95.3 | 78.9 | 5.1 | 1.4 | 14.7 |
| 10:00 - 13:00 | 73,806 | 71,498 | 96.9 | 96.2 | 83.7 | 3.9 | 1.2 | 11.2 |
| 13:00 - 16:00 | 75,128 | 72,426 | 96.4 | 95.4 | 81.4 | 4.8 | 1.6 | 12.1 |
| 16:00 - 19:00 | 74,633 | 71,942 | 96.4 | 93.9 | 77.4 | 6.6 | 1.9 | 14.0 |
| 19:00 - 22:00 | 60,703 | 59,182 | 97.5 | 96.9 | 88.2 | 3.3 | 1.2 | 7.3 |
| 22:00 - 24:00 | 26,039 | 25,871 | 99.4 | 98.3 | 91.9 | 1.7 | 0.9 | 5.5 |
| All Locations Summary | 405,859 | 393,099 | 96.9 | 95.8 | 82.0 | 4.7 | 1.5 | 11.8 |

Transport for London - Live Mileage List

Route: 160

Service Change: 41166

Date: 17/09/2016

Catford, Tho

Reason for Issue

QSI points are highlighted.

| | | OUT DIRECTION | | |
|----------------------|-----------------|--|------------|-------|
| Fiming Point Code | Stop Number | Stop Name | Metres | Miles |
| CATFTL | 40090 | Thomas Lane | | |
| CATFTH | 8409 | Catford Road / Lewisham Town Hall | 343 | 0.21 |
| | 34081 | Plassy Road | 363 | 0.23 |
| | 20543 | Holy Cross School | 419 | 0.26 |
| | 17749 | Sangley Road / St Fillans Road | 268 | 0.17 |
| | 43004 | Sandhurst Road / St Andrews Church | 648 | 0.40 |
| | 43005 | Minard Road | 164 | 0.10 |
| VERLSR | 43007 | Sandhurst Road / Verdant Lane | 154 | 0.10 |
| | 17483 | Parkcroft Road | 660 | 0.41 |
| STMRBR | 17485 | Baring Road | 355 | 0.22 |
| | 17488 | Woodyates Road | 628 | 0.39 |
| | 17490 | Horn Park Lane | 332 | 0.21 |
| | 17491 | Sidcup Road | 391 | 0.24 |
| | 17493 | Westhorne Avenue / Eltham Road | 332 | 0.21 |
| | 12226 | Eltham Green School | 332 | 0.21 |
| | 17495 | Churchbury Road | 363 | 0.23 |
| | 44029 | Campfield Road | 202 | 0.23 |
| MDPKKG | 17497 | Newmarket Green | 305 | 0.19 |
| WIDI KKO | 17499 | Kingsground / Eltham Palace Road | 378 | 0.23 |
| | 17501 | Kingsground / Eltham Hill | 472 | 0.29 |
| | 26667 | Sherard Road | 103 | 0.25 |
| ELTMHB | 16674 | Eltham High Street / Roper Street | 390 | 0.24 |
| CETIVITIE | 12924 | Eltham High Street / Pound Place | 379 | 0.24 |
| ELTMSC | 34443 | Southend Crescent / Wythens Walk | 421 | 0.24 |
| LLTIVISC | 34029 | Holy Trinity Church | 231 | 0.20 |
| | 18984 | Halons Road | 166 | 0.14 |
| | 20043 | Inca Drive | 236 | 0.10 |
| | 2300 | Green Lane | 236 | 0.15 |
| | 19140 | Footscray Rugby Club | 276 | 0.13 |
| NELTSNF | 1680 | New Eltham Station / Footscray Road | 434 | 0.17 |
| INELISINF | 20618 | New Eltham Station / Footstray Road New Eltham Station / Southwood Road | 269 | 0.27 |
| | 18981 | Fiveways | 416 | 0.17 |
| | 25277 | William Barefoot Drive | | |
| | | Montbelle Road | 336 292 | 0.21 |
| | 18979 | | | 0.18 |
| | BP2854 27956 | Edgebury / Domonic Drive Edgebury Primary School | 570 | 0.35 |
| CHICDD | | · , | 511 | 0.32 |
| CHISBP | 27957 | Chislehurst / Gordon Arms | 468 | 0.29 |
| CHICAAA | 27780 | Loop Road | 475 | 0.30 |
| CHISWM | 17523 | Centre Common Road / War Memorial | 533 | 0.33 |
| | 24961 | Bromley Lane / Chislehurst War Memorial | 183 | 0.11 |
| | 16642 | Ashfield Lane | 522 | 0.32 |
| | 16646 | Beaverwood Road | 571 | 0.35 |
| | 18739 | Leas Green | 344 | 0.21 |
| | 16648 | Queen Mary's Hospital | 512 | 0.32 |
| CUD CDC | 16650 | The Green | 364 | 0.23 |
| SIDCPS | 16652 | Carlton Road | 313 | 0.19 |
| | 15182 | Crescent Road | 571 | 0.35 |
| | 25848 | Sidcup Station / Station Road | 160 | 0.10 |
| SIDCSNJ | 36002 | Sidcup Station | 586 | 0.36 |
| | | | | |
| | | | | |

| Total Route Mileage - Out Direction | 17977 | 11.17 | |
|-------------------------------------|--------|-------|--|
| | Metres | Miles | |

Metres

Miles

mas Lane - Sidcup Station

Tranche 748

New Contract

| Timing Point Stop Number Stop Name Metres SIDCSNJ BP2296 Sidcup Station 243 SIDCSNJ BP2296 Hatherley Crescent / Sidcup Station 243 SIDCPS 20437 Carlton Road 580 16661 The Green 138 16649 Queen Mary's Hospital 552 18738 Leas Green 516 16647 Beaverwood Road 305 R0396 Ashfield Lane 702 24843 Bromley Lane / Chislehurst War Memorial 245 CHISWM 17522 Centre Common Road / War Memorial 381 17526 Chislehurst Sainsbury's 296 27850 St Patrick's Church 199 19918 Albany Road / Green Lane 195 CHISBP R0528 Chislehurst J Gordon Arms 165 LISBP Mainridge Road 619 18976 Mainridge Road 619 18976 Mainridge Road 629 18980 Five Station / Footscray Road | 0.15 0.20 0.36 0.09 0.34 0.32 0.19 |
|--|--|
| SIDCPS | 0.20 0.36 0.09 0.34 0.32 0.19 0.44 |
| SIDCPS | 0.20 0.36 0.09 0.34 0.32 0.19 0.44 |
| SIDCPS | 0.36 0.09 0.34 0.32 0.19 0.44 |
| 16651 | 0.09 0.34 0.32 0.19 0.44 |
| 16649 | 0.34 0.32 0.19 0.44 |
| 18738 | 0.32 0.19 0.44 |
| 16647 Beaverwood Road 305 Ro396 Ashfield Lane 702 702 702 702 703 70 | 0.19 0.44 |
| R0396 | 0.44 |
| CHISWM | |
| CHISWM 17522 Centre Common Road / War Memorial 381 17524 Chislehurst / Ashfield Lane 425 17526 Chislehurst / Ashfield Lane 425 17526 Chislehurst / Ashfield Lane 199 19918 Albany Road / Green Lane 195 CHISBP R0528 Chislehurst / Gordon Arms 165 27955 Edgebury Primary School 472 18976 Mainridge Road 619 18978 Montbelle Road 398 18978 Montbelle Road 398 18970 New Eltham Station / Footscray Road 260 19720 New Eltham Station / Southwood Road 560 NELTSNF 18982 New Eltham Station / Footscray Road 225 19139 Footscray Road / Southwood Road 260 NELTSNF 18982 New Eltham Station / Footscray Road 225 19139 Footscray Road / Southend Crescent 20 80562 Halons Road 308 80562 Halons Road 308 80762 | |
| CHISWM 17522 Centre Common Road / War Memorial 381 17524 Chislehurst / Ashfield Lane 425 17526 Chislehurst Sainsbury's 296 27850 St Patrick's Church 199 19918 Albany Road / Green Lane 195 CHISBP R0528 Chislehurst / Gordon Arms 165 27955 Edgebury Primary School 472 18976 Mainridge Road 619 18978 Montbelle Road 398 25276 William Barefoot Drive 365 18980 Fiveways 260 19720 New Eltham Station / Southwood Road 560 NELTSNF 18982 New Eltham Station / Footscray Road 225 19139 Footscray Rugby Club 287 3298 Green Lane 406 R0562 Halons Road 308 3379 Footscray Road / Southend Crescent 220 BP2660 Southend Crescent / Southend Close 221 ELTMHS 16667 Eltham High Street / Foots Cray Roa | 0.15 |
| 17524 | 0.24 |
| 17526 | 0.26 |
| 27850 St Patrick's Church 199 19918 Albany Road / Green Lane 195 19918 Albany Road / Green Lane 195 19918 Albany Road / Green Lane 195 1 | 0.18 |
| 19918 | 0.12 |
| CHISBP R0528 Chislehurst / Gordon Arms 165 27955 Edgebury Primary School 472 18976 Mainridge Road 619 18978 Montbelle Road 398 25276 William Barefoot Drive 365 18980 Fiveways 260 19720 New Eltham Station / Southwood Road 560 NELTSNF 18982 New Eltham Station / Footscray Road 225 3298 Green Lane 406 R0562 Halons Road 308 3379 Footscray Road / Southend Crescent 220 BP2660 Southend Crescent / Southend Close 221 ELTMHS 16667 Eltham High Street / Foots Cray Road 331 20548 Eltham High Street / Foots Cray Road 331 217502 Kingsground / Eltham Hill 326 26668 Eltham Church / High Street 139 MDPKKG 17498 Newmarket Green 399 MDPKKG 17498 Newmarket Green 399 MOPKKG 1 | 0.12 |
| 27955 | 0.12 |
| 18976 | 0.10 |
| 18978 Montbelle Road 398 | 0.28 |
| 25276 William Barefoot Drive 18980 Fiveways 260 19720 New Eltham Station / Southwood Road 560 NELTSNF 18982 New Eltham Station / Footscray Road 225 19139 Footscray Rugby Club 287 3298 Green Lane 406 R0562 Halons Road 308 3379 Footscray Road / Southend Crescent 220 BP2660 Southend Crescent / Southend Close 221 ELTMHS 16667 Eltham High Street / Foots Cray Road 331 20548 Eltham High Street / Pound Place 282 ELTMHB 3381 Eltham High Street / Well Hall Road 275 26668 Eltham Church / High Street 139 17502 Kingsground / Eltham Hill 326 17500 Kingsground / Eltham Palace Road 519 MDPKKG 17498 Newmarket Green 399 MDPKKG 17498 Newmarket Green 399 MDPKKG 17496 Churchbury Road 187 34711 Eltham Green School 308 12225 Middle Park Avenue / Westhorne Avenue 99 R0550 Westhorne Avenue / Eltham Road 302 17489 Alwold Crescent 474 17487 Woodyates Road 302 17489 Alwold Crescent 474 17487 Woodyates Road 258 STMRBR 17486 Baring Road 302 17489 Alwold Crescent 474 17487 Woodyates Road 258 STMRBR 17486 Baring Road 303 17484 Parkcroft Road 341 VERLSR 43006 Sandhurst Road / Verdant Lane 664 43008 Minard Road 477 43008 Minard Road 477 4409 20542 Holy Cross School 317 CATFTH 110 Catford Road / Lewisham Town Hall 574 | 0.35 |
| 18980 Fiveways 260 19720 New Eltham Station / Southwood Road 560 NELTSNF 18982 New Eltham Station / Footscray Road 225 19139 Footscray Rugby Club 287 3298 Green Lane 406 R0562 Halons Road 3379 Footscray Road / Southend Crescent 220 BP2660 Southend Crescent / Southend Close 221 ELTMHS 16667 Eltham High Street / Foots Cray Road 331 20548 Eltham High Street / Pound Place 282 ELTMHB 3381 Eltham High Street / Well Hall Road 275 17502 Kingsground / Eltham Hill 326 17503 Kingsground / Eltham Palace Road 519 MDPKKG 17498 Newmarket Green 399 MDPKKG 1749 | |
| 19720 New Eltham Station / Southwood Road 560 | 0.23 |
| NELTSNF 18982 New Eltham Station / Footscray Road 225 19139 Footscray Rugby Club 287 3298 Green Lane 406 R0562 Halons Road 308 3379 Footscray Road / Southend Crescent 220 BP2660 Southend Crescent / Southend Close 221 ELTMHS 16667 Eltham High Street / Foots Cray Road 331 20548 Eltham High Street / Pound Place 282 ELTMHB 3381 Eltham High Street / Well Hall Road 275 26668 Eltham Church / High Street 139 17502 Kingsground / Eltham Hill 326 17500 Kingsground / Eltham Palace Road 519 MDPKKG 17498 Newmarket Green 399 44030 Campfield Road 201 17496 Churchbury Road 187 34711 Eltham Green School 308 12225 Middle Park Avenue / Westhorne Avenue 99 R0550 Westhorne Avenue / Eltham Road 248 17489 | 0.16 |
| 19139 Footscray Rugby Club 287 | 0.35 |
| 3298 Green Lane 406 R0562 | 0.14 |
| R0562 | 0.18 |
| BP2660 Southend Crescent Southend Crescent Southend Crescent Southend Close Southend Crescent Southend Close Southend Crescent Southend Close Southend Close | 0.25 |
| BP2660 Southend Crescent / Southend Close 221 | 0.19 |
| ELTMHS 16667 Eltham High Street / Foots Cray Road 331 20548 Eltham High Street / Pound Place 282 ELTMHB 3381 Eltham High Street / Well Hall Road 275 26668 Eltham Church / High Street 139 17502 Kingsground / Eltham Hill 326 17500 Kingsground / Eltham Hill 326 17500 Kingsground / Eltham Hill 326 17498 Newmarket Green 399 MDPKKG 17496 Churchbury Road 187 B17496 Churchbury Road 187 187 MIDRE State Middle Park Avenue / Westhorne Avenue 99 180 MESTON Westhorne Avenue / Eltham Road 248 174 MODRE State 17489 Alwold Crescent 474 474 <td>0.14</td> | 0.14 |
| Beltham High Street / Pound Place 282 | 0.14 |
| ELTMHB 3381 Eltham High Street / Well Hall Road 275 26668 Eltham Church / High Street 139 17502 Kingsground / Eltham Hill 326 17500 Kingsground / Eltham Palace Road 519 MDPKKG 17498 Newmarket Green 399 44030 Campfield Road 201 17496 Churchbury Road 187 34711 Eltham Green School 308 12225 Middle Park Avenue / Westhorne Avenue 99 R0550 Westhorne Avenue / Eltham Road 248 17492 Sidcup Road 302 17489 Alwold Crescent 474 17487 Woodyates Road 258 STMRBR 17486 Baring Road 637 VERLSR 43006 Sandhurst Road / Verdant Lane 664 VERLSR 43008 Minard Road 146 34231 Sandhurst Road / St Andrews Church 246 17748 Sandhurst Road / St Fillans Road 477 20542 Holy Cross School 317 CATFTH 110 Catford Road / Lew | 0.21 |
| 26668 | 0.18 |
| 17502 Kingsground / Eltham Hill 326 17500 Kingsground / Eltham Palace Road 519 MDPKKG 17498 Newmarket Green 399 44030 Campfield Road 201 17496 Churchbury Road 187 34711 Eltham Green School 308 12225 Middle Park Avenue / Westhorne Avenue 99 R0550 Westhorne Avenue / Eltham Road 248 17492 Sidcup Road 302 17489 Alwold Crescent 474 17487 Woodyates Road 258 STMRBR 17486 Baring Road 637 17484 Parkcroft Road 341 VERLSR 43006 Sandhurst Road / Verdant Lane 664 43008 Minard Road 146 34231 Sandhurst Road / St Andrews Church 246 17748 Sandhurst Road / St Fillans Road 477 20542 Holy Cross School 317 CATFTH 110 Catford Road / Lewisham Town Hall 574 | 0.17 |
| MDPKKG | 0.09 |
| MDPKKG 17498 Newmarket Green 399 44030 Campfield Road 201 17496 Churchbury Road 187 34711 Eltham Green School 308 12225 Middle Park Avenue / Westhorne Avenue 99 R0550 Westhorne Avenue / Eltham Road 248 17492 Sidcup Road 302 17489 Alwold Crescent 474 17487 Woodyates Road 258 STMRBR 17486 Baring Road 637 17484 Parkcroft Road 341 VERLSR 43006 Sandhurst Road / Verdant Lane 664 43008 Minard Road 146 34231 Sandhurst Road / St Andrews Church 246 17748 Sandhurst Road / St Fillans Road 477 20542 Holy Cross School 317 CATFTH 110 Catford Road / Lewisham Town Hall 574 | 0.20 |
| A4030 Campfield Road 201 | 0.32 |
| 17496 Churchbury Road 187 | 0.25 |
| 34711 Eltham Green School 308 | 0.12 |
| 12225 Middle Park Avenue / Westhorne Avenue 99 R0550 Westhorne Avenue / Eltham Road 248 17492 Sidcup Road 302 17489 Alwold Crescent 474 17487 Woodyates Road 258 STMRBR 17486 Baring Road 637 17484 Parkcroft Road 341 VERLSR 43006 Sandhurst Road / Verdant Lane 664 43008 Minard Road 146 34231 Sandhurst Road / St Andrews Church 246 17748 Sandhurst Road / St Fillans Road 477 20542 Holy Cross School 317 CATFTH 110 Catford Road / Lewisham Town Hall 574 | 0.12 |
| R0550 Westhorne Avenue / Eltham Road 248 17492 Sidcup Road 302 17489 Alwold Crescent 474 17487 Woodyates Road 258 STMRBR 17486 Baring Road 637 17484 Parkcroft Road 341 VERLSR 43006 Sandhurst Road / Verdant Lane 664 43008 Minard Road 146 34231 Sandhurst Road / St Andrews Church 246 17748 Sandhurst Road / St Fillans Road 477 20542 Holy Cross School 317 CATFTH 110 Catford Road / Lewisham Town Hall 574 1748 174 | 0.19 |
| 17492 Sidcup Road 302 17489 Alwold Crescent 474 17487 Woodyates Road 258 STMRBR 17486 Baring Road 637 17484 Parkcroft Road 341 VERLSR 43006 Sandhurst Road / Verdant Lane 664 43008 Minard Road 146 34231 Sandhurst Road / St Andrews Church 246 17748 Sandhurst Road / St Fillans Road 477 20542 Holy Cross School 317 CATFTH 110 Catford Road / Lewisham Town Hall 574 | 0.06 |
| 17489 Alwold Crescent 474 17487 Woodyates Road 258 STMRBR 17486 Baring Road 637 17484 Parkcroft Road 341 VERLSR 43006 Sandhurst Road / Verdant Lane 664 43008 Minard Road 146 34231 Sandhurst Road / St Andrews Church 246 17748 Sandhurst Road / St Fillans Road 477 20542 Holy Cross School 317 CATFTH 110 Catford Road / Lewisham Town Hall 574 | 0.15 |
| 17487 Woodyates Road 258 STMRBR 17486 Baring Road 637 17484 Parkcroft Road 341 VERLSR 43006 Sandhurst Road / Verdant Lane 664 43008 Minard Road 146 34231 Sandhurst Road / St Andrews Church 246 17748 Sandhurst Road / St Fillans Road 477 20542 Holy Cross School 317 CATFTH 110 Catford Road / Lewisham Town Hall 574 | 0.19 |
| STMRBR 17486 Baring Road 637 17484 Parkcroft Road 341 VERLSR 43006 Sandhurst Road / Verdant Lane 664 43008 Minard Road 146 34231 Sandhurst Road / St Andrews Church 246 17748 Sandhurst Road / St Fillans Road 477 20542 Holy Cross School 317 CATFTH 110 Catford Road / Lewisham Town Hall 574 | 0.29 |
| 17484 Parkcroft Road 341 VERLSR 43006 Sandhurst Road / Verdant Lane 664 43008 Minard Road 146 34231 Sandhurst Road / St Andrews Church 246 17748 Sandhurst Road / St Fillans Road 477 20542 Holy Cross School 317 CATFTH 110 Catford Road / Lewisham Town Hall 574 | 0.16 |
| 17484 Parkcroft Road 341 VERLSR 43006 Sandhurst Road / Verdant Lane 664 43008 Minard Road 146 34231 Sandhurst Road / St Andrews Church 246 17748 Sandhurst Road / St Fillans Road 477 20542 Holy Cross School 317 CATFTH 110 Catford Road / Lewisham Town Hall 574 | 0.40 |
| VERLSR 43006 Sandhurst Road / Verdant Lane 664 43008 Minard Road 146 34231 Sandhurst Road / St Andrews Church 246 17748 Sandhurst Road / St Fillans Road 477 20542 Holy Cross School 317 CATFTH 110 Catford Road / Lewisham Town Hall 574 | 0.21 |
| 43008 Minard Road 146 34231 Sandhurst Road / St Andrews Church 246 17748 Sandhurst Road / St Fillans Road 477 20542 Holy Cross School 317 CATFTH 110 Catford Road / Lewisham Town Hall 574 | 0.41 |
| 34231 Sandhurst Road / St Andrews Church 246 17748 Sandhurst Road / St Fillans Road 477 20542 Holy Cross School 317 CATFTH 110 Catford Road / Lewisham Town Hall 574 | 0.09 |
| 17748 Sandhurst Road / St Fillans Road 477 20542 Holy Cross School 317 CATFTH 110 Catford Road / Lewisham Town Hall 574 | 0.15 |
| 20542 Holy Cross School 317 CATFTH 110 Catford Road / Lewisham Town Hall 574 | 0.30 |
| CATFTH 110 Catford Road / Lewisham Town Hall 574 | 0.20 |
| | 0.36 |
| Z-TO | 0.15 |
| | 0.13 |

Transport for London - Live Mileage List

Route: 660

Service Change: 41222 Date: 17/09/2016 Catford Bus Garage School

Reason for Issue

Miles

Metres

QSI points are highlighted.

| Timing Point | | OUT DIRECTION | | |
|--------------|-------------|-------------------------------------|-----------|----------|
| Code | Stop Number | Stop Name | Metres | Miles |
| BRRDDR | 33056 | Newquay Road | Wickies . | 14.11.03 |
| | 2127 | Inchmery Road | 213 | 0.13 |
| | 1995 | Bargery Road | 257 | 0.16 |
| CATFTHB | 14625 | Bromley Road / Lewisham Town Hall | 363 | 0.23 |
| | 34080 | Brownhill Road / The Catford Centre | 351 | 0.22 |
| | 17477 | Laleham Road | 404 | 0.25 |
| | 17479 | Brownhill Road / St Fillans Road | 289 | 0.18 |
| | 17481 | Torridon Road | 475 | 0.30 |
| | 17483 | Parkcroft Road | 672 | 0.42 |
| STMRBR | 17485 | Baring Road | 355 | 0.22 |
| | 17488 | Woodyates Road | 628 | 0.39 |
| | 17490 | Horn Park Lane | 332 | 0.21 |
| | 17491 | Sidcup Road | 391 | 0.24 |
| | 17493 | Westhorne Avenue / Eltham Road | 332 | 0.21 |
| | 12226 | Eltham Green School | 332 | 0.21 |
| | 17495 | Churchbury Road | 363 | 0.23 |
| | 44029 | Campfield Road | 202 | 0.13 |
| MDPKKG | 17497 | Newmarket Green | 305 | 0.19 |
| | 17499 | Kingsground / Eltham Palace Road | 378 | 0.23 |
| | 17501 | Kingsground / Eltham Hill | 472 | 0.29 |
| | 26667 | Sherard Road | 103 | 0.06 |
| ELTMHB | 14710 | Eltham High Street / Roper Street | 421 | 0.26 |
| | R0554 | Eltham High Street / Pound Place | 364 | 0.23 |
| | 16666 | Eltham High Street / Westmount Road | 189 | 0.12 |
| | 16668 | Bexley Road / Glenesk Road | 409 | 0.25 |
| BXRDRR | BP3597 | Bexley Road / Crown Woods School | 659 | 0.41 |
| | | | | |
| | | | | |
| | | Total Davids Mileage Out Discreti | 0250 | F 7F |
| | | Total Route Mileage - Out Direction | 9259 | 5.75 |

e - Avery Hill, Crown Woods

Tranche 748

New Contract

| | | BACK DIRECTION | | |
|--------------|-------------|--|--------|-------|
| Timing Point | | | | |
| Code | Stop Number | Stop Name | Metres | Miles |
| BXRDRR | BP3597 | Bexley Road / Crown Woods School | | |
| | 16671 | University Of Greenwich / Mansion Site | 2063 | 1.28 |
| | 16669 | Bexley Road / Glenesk Road | 520 | 0.32 |
| | 16667 | Eltham High Street / Foots Cray Road | 367 | 0.23 |
| | 20548 | Eltham High Street / Pound Place | 282 | 0.18 |
| ELTMHB | 3381 | Eltham High Street / Well Hall Road | 275 | 0.17 |
| | 26668 | Eltham Church / High Street | 139 | 0.09 |
| | 17502 | Kingsground / Eltham Hill | 326 | 0.20 |
| | 17500 | Kingsground / Eltham Palace Road | 519 | 0.32 |
| MDPKKG | 17498 | Newmarket Green | 399 | 0.25 |
| | 44030 | Campfield Road | 201 | 0.12 |
| | 17496 | Churchbury Road | 187 | 0.12 |
| | 34711 | Eltham Green School | 308 | 0.19 |
| | R0550 | Westhorne Avenue / Eltham Road | 346 | 0.21 |
| | 17492 | Sidcup Road | 302 | 0.19 |
| | 17489 | Alwold Crescent | 474 | 0.29 |
| | 17487 | Woodyates Road | 258 | 0.16 |
| STMRBR | 17486 | Baring Road | 637 | 0.40 |
| | 17484 | Parkcroft Road | 341 | 0.21 |
| | 14432 | Brownhill Road / Wellmeadow Road | 362 | 0.22 |
| | 17482 | Torridon Road | 425 | 0.26 |
| | BP3538 | Stainton Road | 203 | 0.13 |
| | 17480 | Brownhill Road / St Fillans Road | 328 | 0.20 |
| | 17478 | Laleham Road | 261 | 0.16 |
| | 34081 | Plassy Road | 280 | 0.17 |
| CATFTHB | 26276 | Bromley Road / Lewisham Town Hall | 397 | 0.25 |
| | 26274 | Inchmery Road | 481 | 0.30 |
| | 1998 | Newquay Road | 254 | 0.16 |
| BRRDDR | BP4534 | Catford Garage | 249 | 0.15 |
| | | 7.10.149 0.10 | 44405 | 6.0= |
| | | Total Route Mileage - Back Direction | 11184 | 6.95 |
| | | | Metres | Miles |